Signed b	y Council: Wyi	ndham City	y Council, PP Re	ef: WYP5185/1	1, Cert Ref: WYS			cation: 03/12/2015		
	DI		DF SUB	וואוכות	אר	STAGE N		LRS USE ONLY		N NUMBER
	ГЬ						•	EDITION	PS	710502R
LOCATION OF LAND					COUNCIL CERTIFICATION AND ENDORSEMENT					
PARISH:				COUNCIL NAME: WYNDHAM CITY COUNCIL REF:						
TOWNSHIP: WERRIBEE CROWN ALLOTMENTS: 22A (PART), 10A (PART)				(1) THIS PLAN IS CERTIFIED UNDER SECTION 6 OF THE SUBDIVISION ACT 1988. (2) THIS PLAN IS CERTIFIED UNDER SEC. 11(7) OF THE SUBDIVISION ACT 1988.						
PARISH:	ARISH: MAMBOURIN			DATE OF ORIGINAL CERTIFICATION UNDER SECTION 6 / /						
CROWN AL	ROWN ALLOTMENTS: 4A, 5A, 6A, 7A, 8A, 9A & 2007			(3) THIS IS A STATEMENT OF COMPLIANCE ISSUED UNDER SECTION 21 OF THE SUBDIVISION ACT 1988						
	CROWN ALLOTMENTS: G (PT) & H (PT) SECTION 7			OPEN SPACE:						
CROWN AL	CROWN ALLOTMENT: 7 (PT) & 8 (PT) SECTION 8			(A) A REQUIREMENT FOR PUBLIC OPEN SPACE UNDER SECTION 18 OF THE						
LAST PLA	LAST PLAN REF: PS 707862C LOT L TP 946109N CA 2007			SUBDIVISION ACT 1988 HAS NOT BEEN MADE (B) THE REQUIREMENT HAS BEEN SATISFIED (C) THE REQUIREMENT IS TO BE SATISFIED IN STAGE:						
TTTLL NLI	TITLE REFERENCE: VOL FOL VOL 11416 FOL 247					(C) THE REQUIREMENT IS TO BE SATISFIED IN STADE:				
POSTAL A	DDRESS:	DRESS: CNR PRINCES HIGHWAY & MALTBY BYPASS WERRIBEE 3030			COUNCIL DELEGATE COUNCIL SEAL					
OF APPRO>	CO-ORDINATES: E 293 000 PPROX. CENTRE N 5 800 300 AND IN PLAN ZONE FE			SURVEYOR'S PLAN VERSION DATE / /						
ZONE 55					1	RE-CERTIFIED UNDER SECTION 11(7) OF THE SUBDIVISION ACT 1988				
VE	ESTING C	IF ROA	DS OR RE	SERVES		COUNCIL DELEGATE COUNCIL SEAL				
IDENTIFIER	COUNCIL/BODY/PERSON			N	SURVEYOR'S PLAN VERSION					
R1 (ROAD)				DATE						
	RESERVE No.1MELBOURNE WATER CORPORATIONRESERVE No.2MELBOURNE WATER CORPORATION									
	10.2									
					N	IOTATIONS				
	LIMITATIO							OTHER PURPOSE OF F		
15m APPI	LIES TO VOL	. 11416 FC	OL 247			TO REMOVE EASEMENT E-17 ON PS 707862C AND CREATED IN PS 707862C				
THIS IS A SPEAR PLAN STAGING: THIS IS NOT A STAGED SUBDIVISION					AND AFFECTING ROAD R1 ON THIS PLAN. TO REMOVE EASEMENT E-4 (PART) ON PS 707862C AND CREATED IN PS 707862C					
									S 707862C	
				AND AFFECTING ROAD R1 ON THIS PLAN.						
PLANNING PERMIT NO: WYP5185/11					GROUNDS FOR EASEMENT REMOVAL: BY AGREEMENT OF ALL INTERESTED PARTIES UNDER					
	/							SECTION 6(1)(k) OF THE SU		
SURVEY: THIS PLAN IS BASED ON SURVEY (PS 636838S)					LOTS 1 TO 380 & A TO L (ALL INCLUSIVE) HAVE BEEN OMITTED FROM THIS PLAN				USIVE) HAVE	
THIS SURVEY HAS BEEN CONNECTED TO PERMANENT MARKS:										
IN PROCL	AIMED SURV	'EY AREA	a number:					RIVER	WALK	RELEASE 11
			E	ASEMEN	T INFORMA	TION				
LEGEND:	A - APPL	JRTENAN	T EASEMENT		1BERING EASEN		NCUMB	ERING EASEMENT (ROAD)		LRS USE ONLY
										STATEMENT OF COMPLIANCE
EASEMENT	PURPOSE			WIDTH	ORIGIN		ΙΔΝΓ) BENEFITED/IN FAVOUR OF		EXEMPTION STATEMENT
REFERENCE				(METRES)				DENETTED/INTAVOUR UI		RECEIVED
										DATE / /

				L RS USE ONLY PLAN REGISTERED
		SEE SHEET 2		TIME
				DATE / /
				ASSISTANT REGISTRAR OF TITLES
				SHEET 1 OF 12 SHEETS
	CRA SURVEY PTY LTD LAND SURVEYORS TOWN PLANNERS	LICENSED SURV	/EYOR: P.J.S. TYNKKYNEN	DATE / /
	DEVELOPMENT CONSULTANTS	SIGNATURE: DI	IGITALLY SIGNED	
_	7A/346 Belmore Road office@crsurvey.com.au Balwyn Vic 3103 Tel: 03 9890 0933	REF: 3936PS11	VERSION: 8 (12.06.15)	COUNCIL DELEGATE SIGNATURE ORIGINAL SHEET SIZE A3

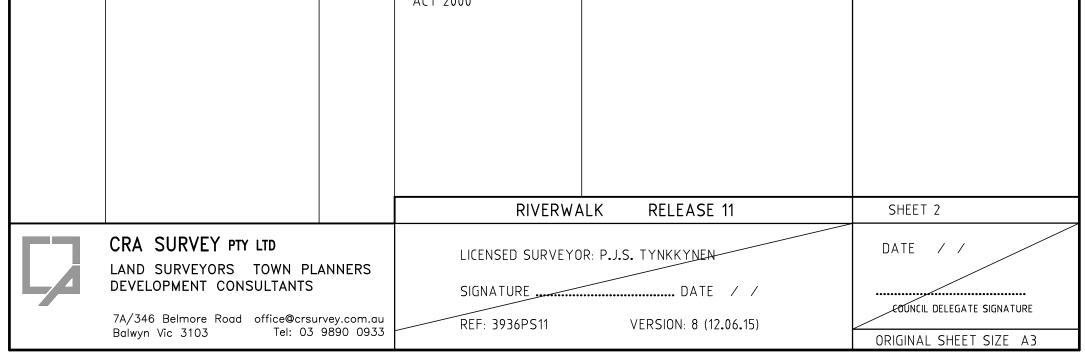
PLAN OF SUBDIVISION

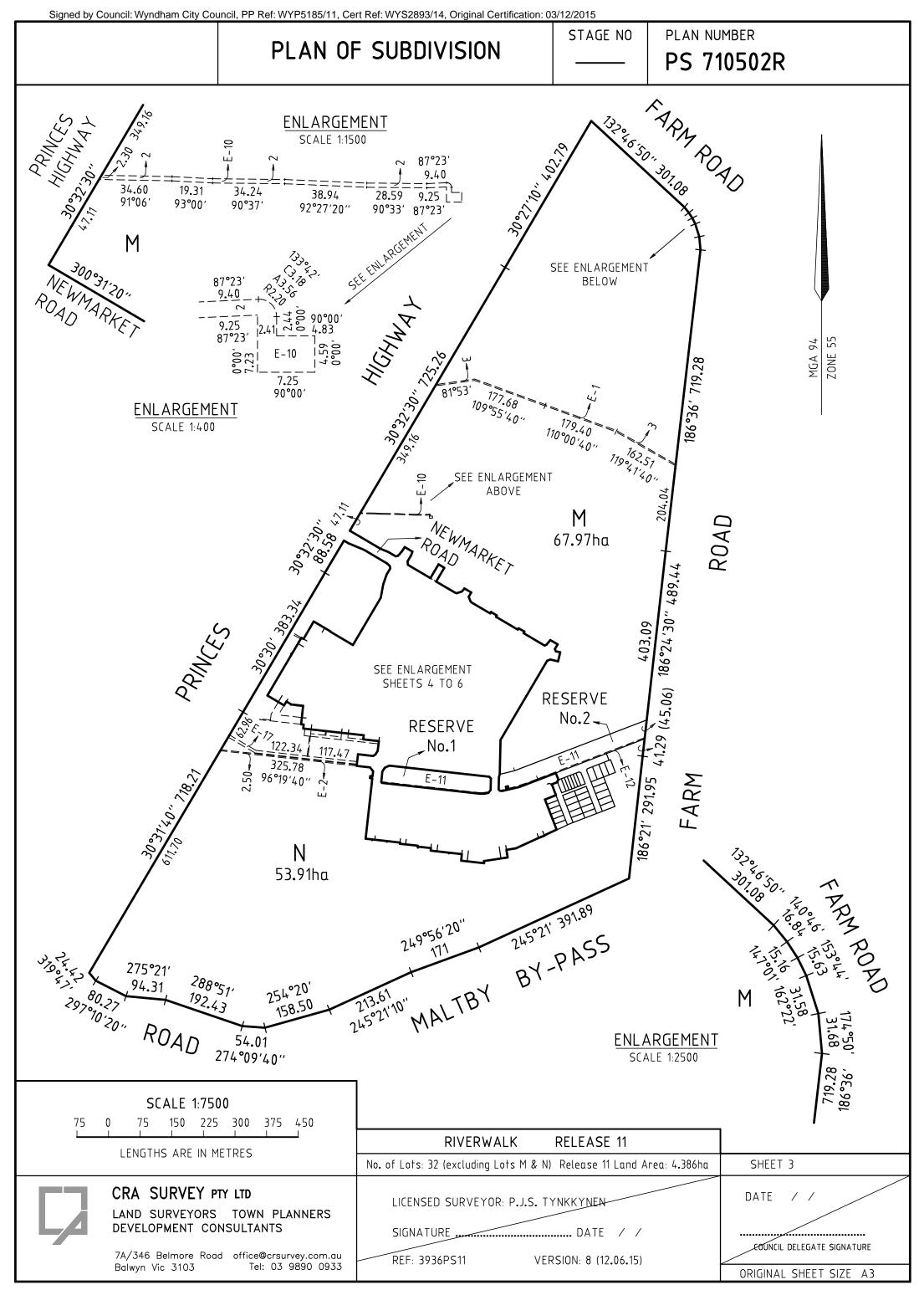
PLAN NUMBER

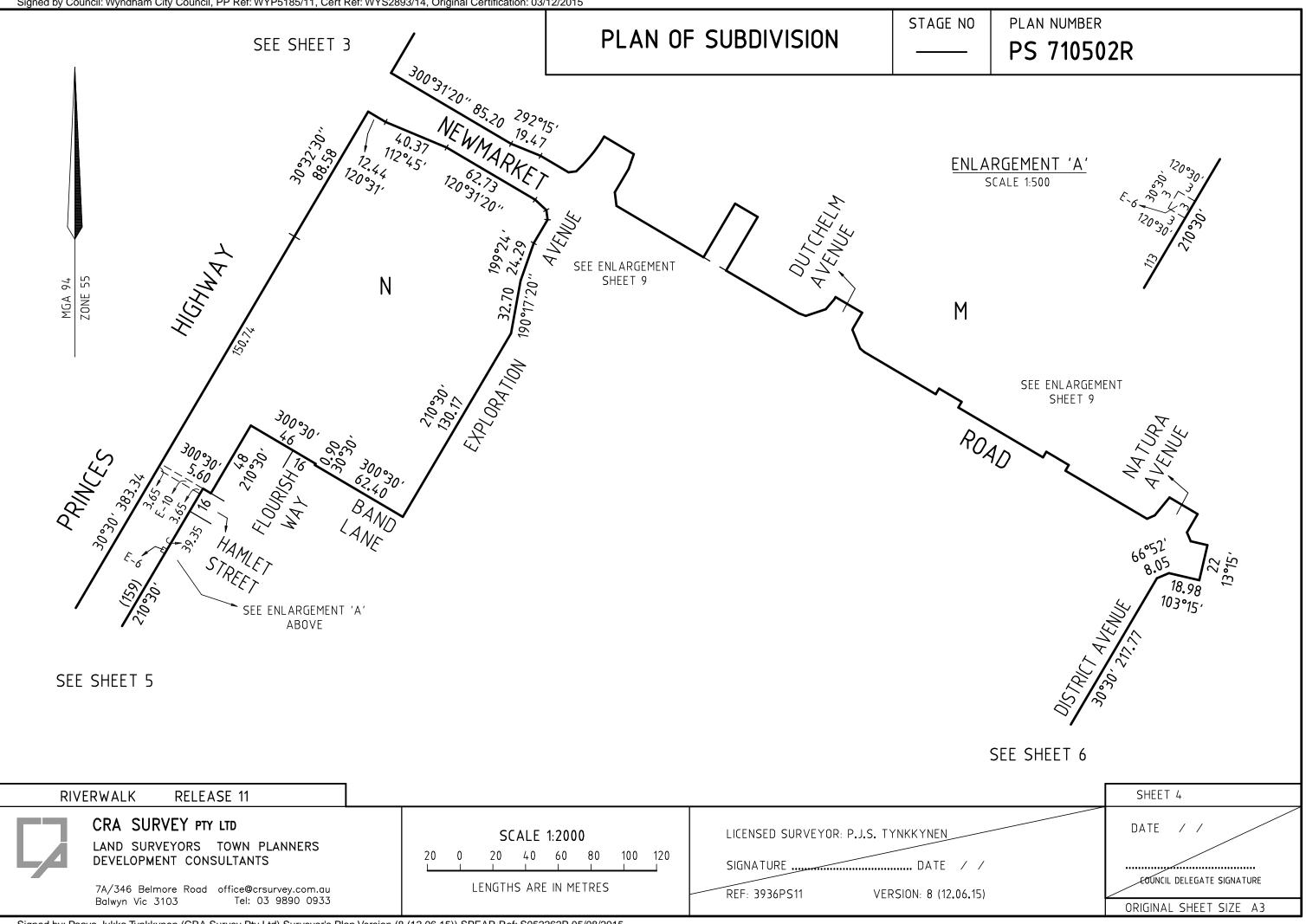
STAGE NO

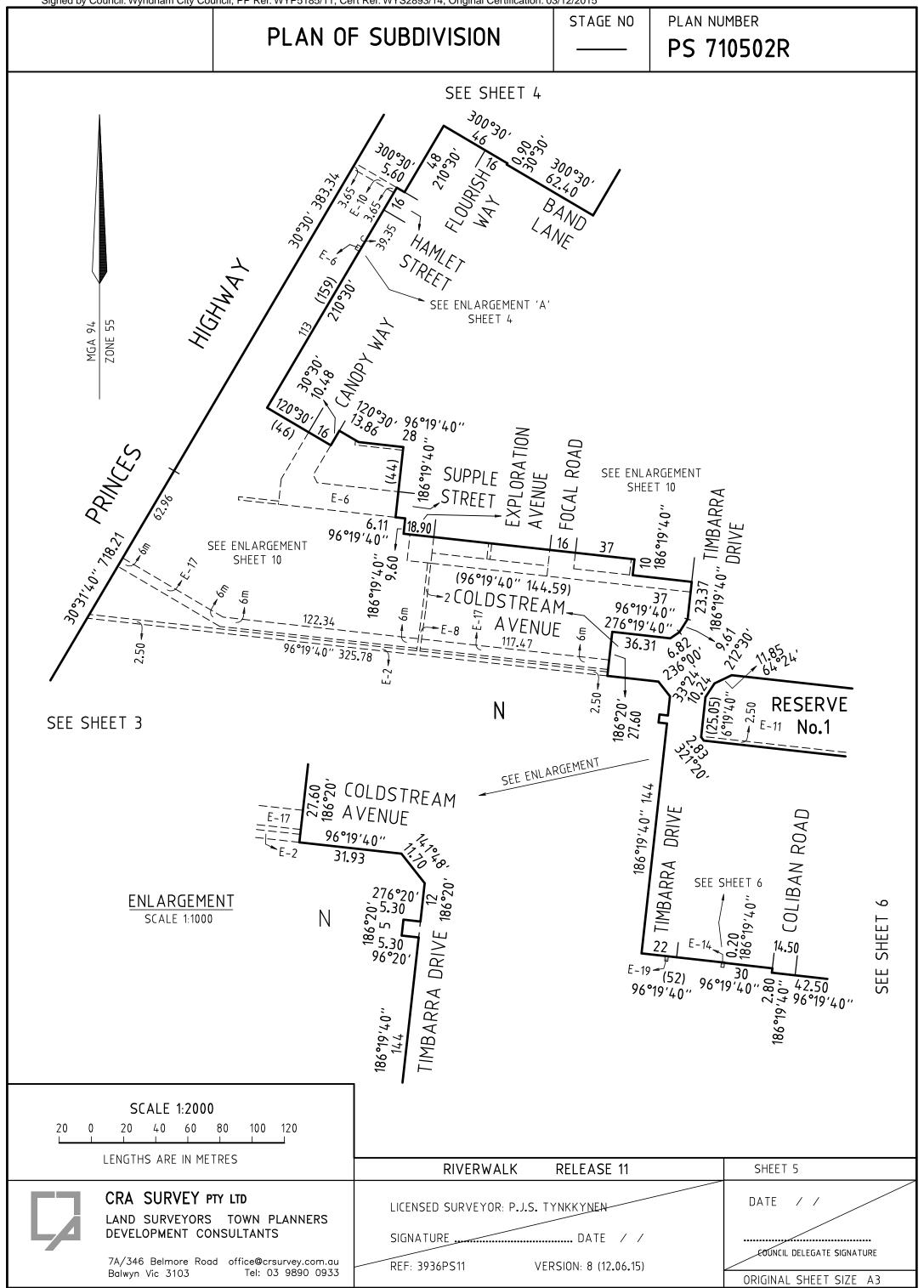
PS 710502R

		EASEMEN	T INFORMATION	
LEGENI	D: A – APPURTENANT EA	ASEMENT E – ENCUI	MBERING EASEMENT R - E	NCUMBERING EASEMENT (ROAD)
EASEMENT REFERENCE	PURPOSE	WIDTH (METRES)	ORIGIN	LAND BENEFITED/IN FAVOUR OF
E-1	SEWERAGE	3	PS412756U	CITY WEST WATER LIMITED
E-2 SEWERAGE		2.50	PS636838S	CITY WEST WATER LIMITED
E-5	DRAINAGE	2	PS641301K	WYNDHAM CITY COUNCIL
E-6			PS636838S PS636838S	WYNDHAM CITY COUNCIL CITY WEST WATER LIMITED
E-7	DRAINAGE	SEE PLAN	PS636838S	WYNDHAM CITY COUNCIL
E-8	SEWERAGE	2	PS636838S	CITY WEST WATER LIMITED
E-9	DRAINAGE	2	PS636838S	WYNDHAM CITY COUNCIL
E-10	POWERLINE	SEE PLAN	PS636838S – SEC 88 ELECTRICITY INDUSTRY ACT 2000	POWERCOR AUSTRALIA LTD
E-11	DRAINAGE	SEE PLAN	PS636838S	MELBOURNE WATER CORPORATION
E-12	DRAINAGE SEWERAGE	2.50 2.50	PS636838S PS636838S	MELBOURNE WATER CORPORATION CITY WEST WATER LIMITED
E-13 SEWERAGE		2	P\$707855Y	CITY WEST WATER CORPORATION
E-14	SEWERAGE	2	PS707851H	CITY WEST WATER CORPORATION
E–16 DRAINAGE		2	PS707855Y	WYNDHAM CITY COUNCIL
E-17	DRAINAGE	6	INST.No	MELBOURNE WATER CORPORATION
E-18	DRAINAGE SEWERAGE	SEE PLAN SEE PLAN	INST.No PS636838S	MELBOURNE WATER CORPORATION CITY WEST WATER LIMITED
E-19	DRAINAGE	SEE PLAN	PS707851H	WYNDHAM CITY COUNCIL
E-21	CARRIAGEWAY POWERLINE	SEE PLAN SEE PLAN	PS707862C PS707862C – SEC 88 ELECTRICITY INDUSTRY ACT 2000	POWERCOR AUSTRALIA LTD POWERCOR AUSTRALIA LTD
E-22	DRAINAGE SEWERAGE CARRIAGEWAY POWERLINE	SEE PLAN SEE PLAN SEE PLAN SEE PLAN	PS636838S PS636838S PS707862C PS707862C - SEC 88 ELECTRICITY INDUSTRY ACT 2000	MELBOURNE WATER CORPORATION CITY WEST WATER LIMITED POWERCOR AUSTRALIA LTD POWERCOR AUSTRALIA LTD
CARRIAGEWAY SEE PLA		SEE PLAN SEE PLAN SEE PLAN	PS636838S PS707862C PS707862C - SEC 88 ELECTRICITY INDUSTRY ACT 2000	MELBOURNE WATER CORPORATION POWERCOR AUSTRALIA LTD POWERCOR AUSTRALIA LTD

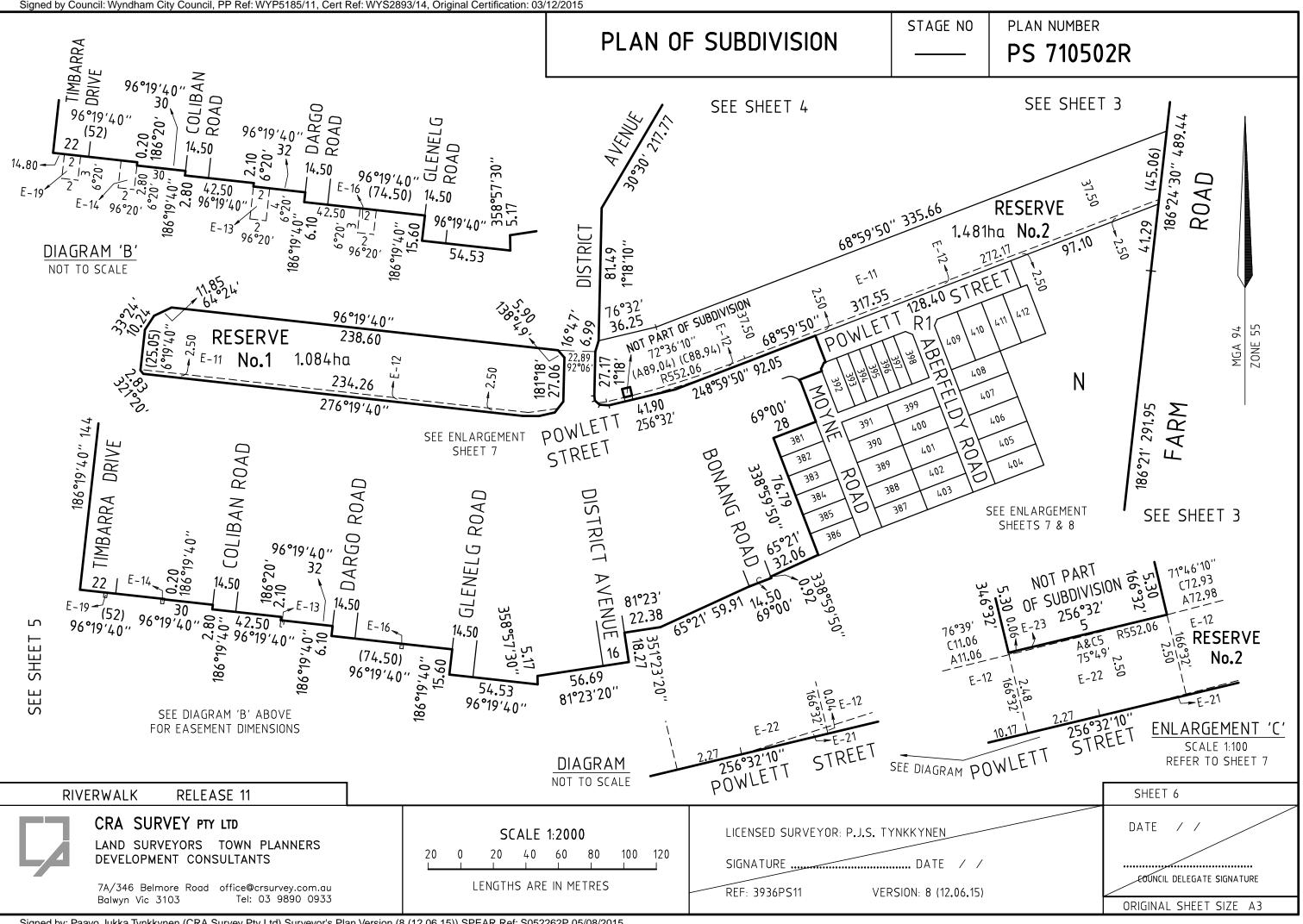


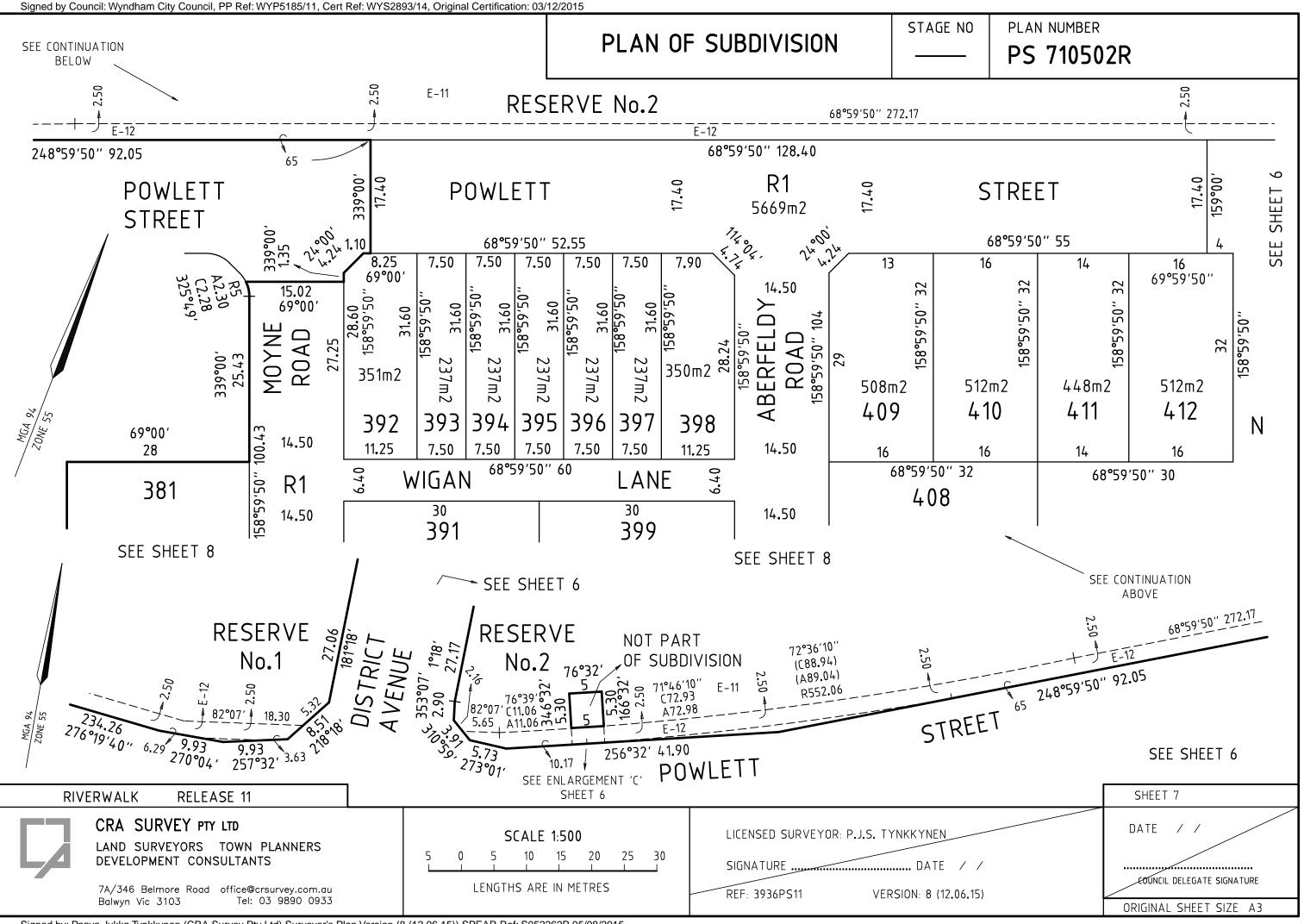






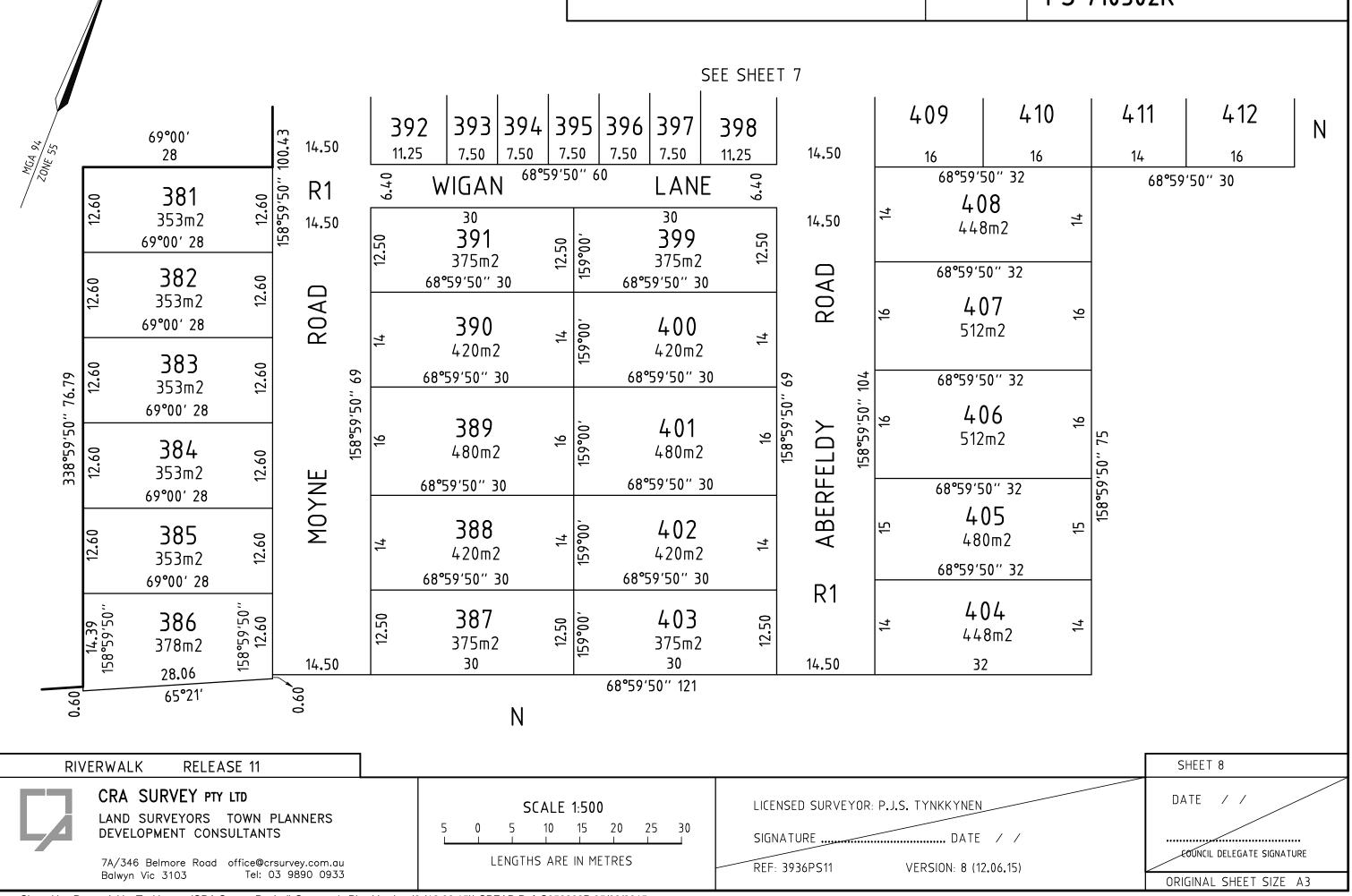






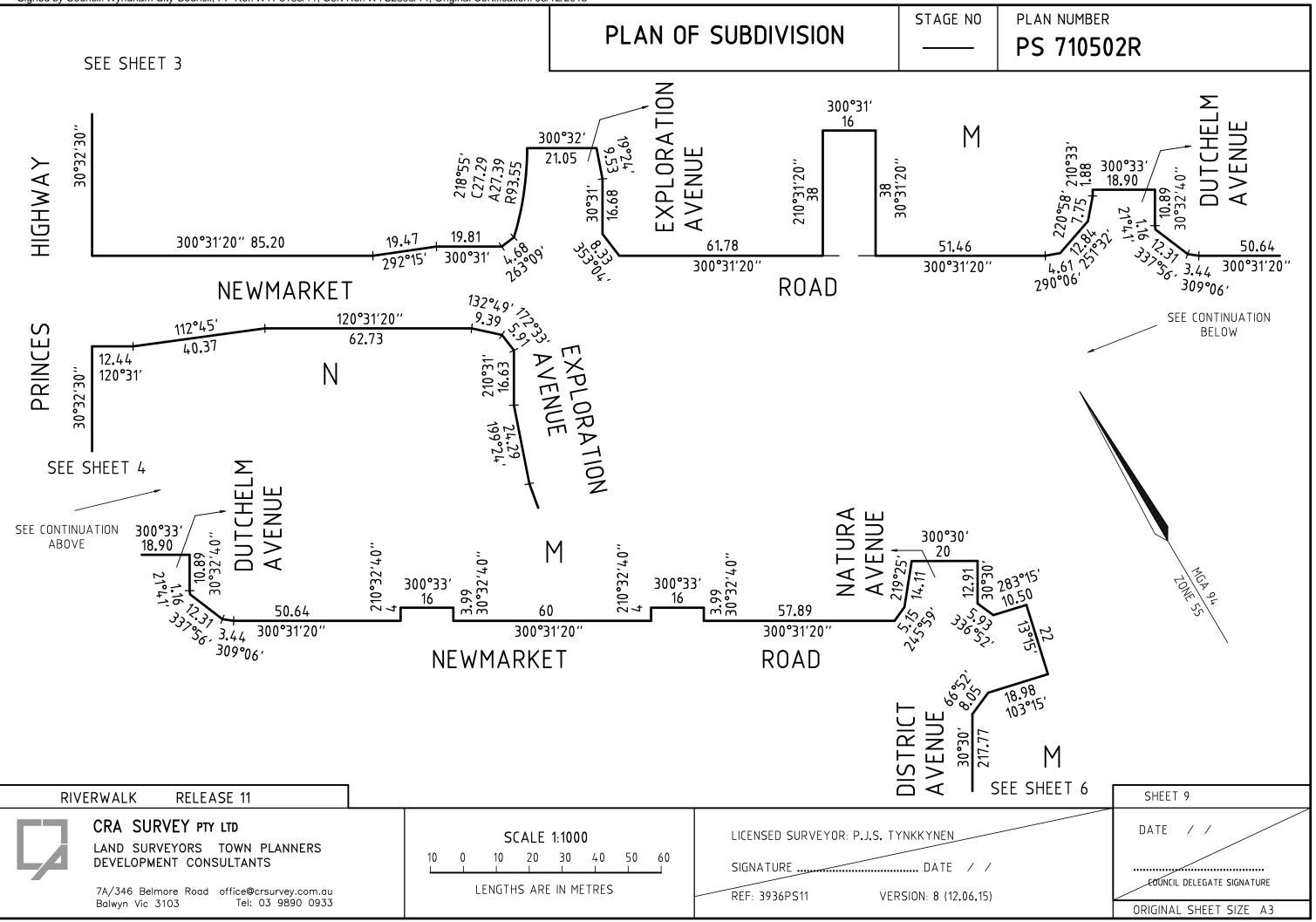
PLAN OF SUBDIVISION

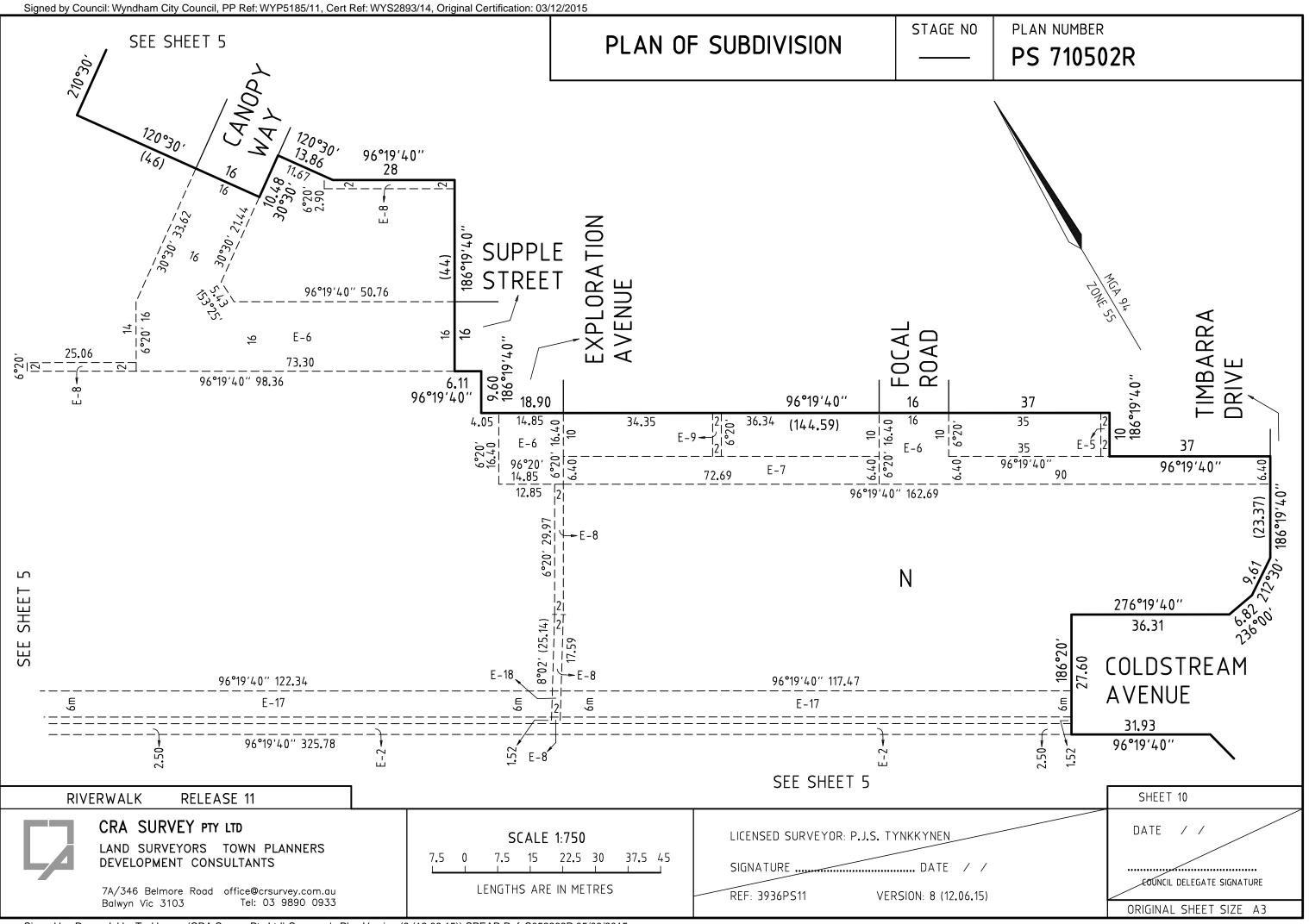
STAGE NO



Signed by: Paavo Jukka Tynkkynen (CRA Survey Pty Ltd) Surveyor's Plan Version (8 (12.06.15)) SPEAR Ref: S052262P 05/08/2015

PLAN NUMBER **PS 710502R**





PLAN OF SUBDIVISION

PLAN NUMBER

STAGE NO

PS 710502R

CREATION OF RESTRICTION "A"

LAND BURDENED AND LAND BENEFITED: REFER TO TABLE 1

DESCRIPTION OF RESTRICTION

The registered proprietor or proprietors for the time being of any burdened lot on this plan to which this restriction applies shall not build or permit to be built or remain on the lot any building other than a building which has been constructed in accordance with endorsed memorandum of common provisions registered in dealing no ______ which memorandum of common provisions is incorporated into this plan.

This restriction shall cease to have affect 10 years after the date of registration of this plan.

CREATION OF RESTRICTION "B"


LAND BURDENED AND LAND BENEFITED: REFER TO TABLE 1

DESCRIPTION OF RESTRICTION

The registered proprietor or proprietors for the time being of any burdened lot must not:

- B1 build or erect or permit to be built or erected or remain on the burdened lot or any part of it, any building or structure other than a building or structure which has been constructed in accordance with plans, drawings, designs and specifications which have first been approved in writing by Places Victoria ABN 61 868 774 623 in accordance with Places Victoria's Riverwalk Design Requirements and Controls as amended from time to time;
- B2 erect or allow any signs to remain on the burdened lot other than the following:
 - B2.1 where a dwelling constructed on the burdened lot has been completed and is offered for sale (but not if the burdened lot remains vacant or the dwelling is partly completed and is offered for sale) any real estate agent's "for sale" sign not exceeding 2.4 metres x 1.8 metres; or
 - B2.2 during the period of construction of a dwelling on the burdened lot signs of builders and tradespersons who are carrying out construction work on the burdened lot;
- B3 use the burdened lot or any part of it as a display home except with Places Victoria's prior written consent.

Restriction B shall cease to have affect 10 years after the date of registration of this plan.



PLAN OF SUBDIVISION

PLAN NUMBER

STAGE NO

PS 710502R

TABLE 1

LAND BURDENED AND LAND BENEFITED – REFER RESTRICTIONS "A" AND "B"

CREATION OF RESTRICTION

BURDENED LOT No	BENEFITING LOTS
381	382
382	381, 383
383	382, 384
384	383, 385
385	384, 386
386	385
387	388, 403
388	387, 389, 402
389	388, 390, 401
390	389, 391, 400
391	390, 399
392	393
393	392, 394
394	393, 395
395	394, 396
396	395, 397
397	396, 398
398	397
399	391, 400
400	390, 399, 401
401	389, 400, 402
402	388, 401, 403
403	387, 402
404	405
405	404, 406
406	405, 407
407	406, 408
408	407, 409, 410
409	408, 410
410	408, 409, 411
411	410, 412
412	411

