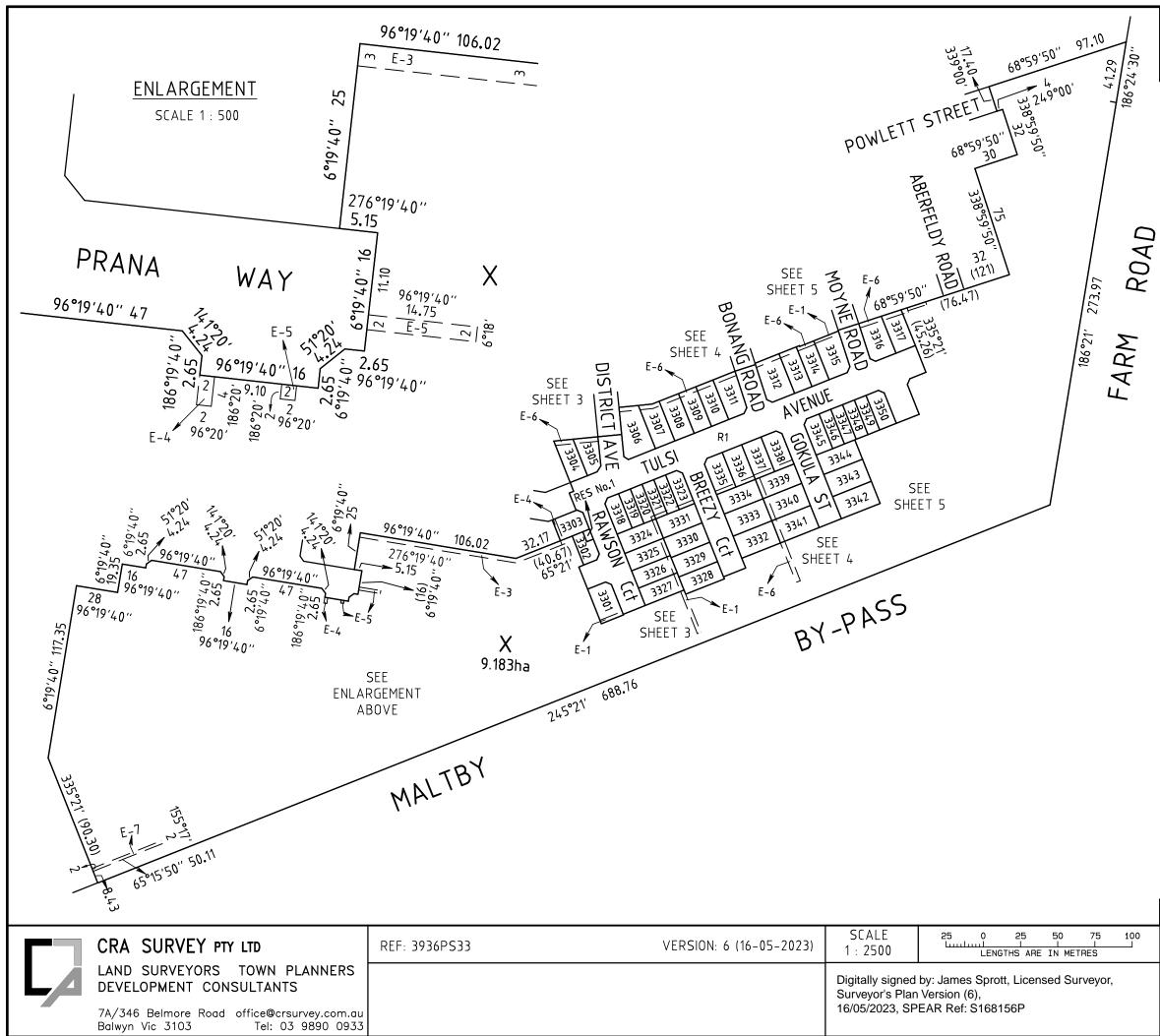
PLAN OF SUBDIVISION			EDIT	ION 1	PS842938	3N	
LOCATION OF	LAND			Council Name	e: Wyndham City (Council	
PARISH: MAMBOURIN CROWN ALLOTMENTS: G (PT) & H (PT) SECTION 7			Planning Perr SPEAR Refer Certification		′P11630/19 68156P		
TITLE REFERENCE LAST PLAN REF:	TITLE REFERENCE: VOL FOL LAST PLAN REF: LOT W ON PS842937Q			Statement of	f Compliance	ion 6 of the Subdivision Ac ce issued under section 21	t 1988 of the Subdivision Act 1988
				has been mad	t for public open s de and the require	ment has been satisfied	8A of the Subdivision Act 1988
POSTAL ADDRESS (at time of subdiv		ALTBY BYPAS	S	Digitally signe	ed by: Mark Tenne	r for Wyndham City Counci	l on 23/05/2023
MGA 94 CO-ORDIN (of approx centre of		ZONE 55 GDA 94					
١	/ESTING OF ROADS OR RES	SERVES				NOTATIONS	
IDENTIFIER	COUNCIL/BOI						
ROAD R1 RESERVE No.1	WYNDHAM CITY (POWERCOR AUST						
	NOTATIONS						
PLANNING PERMIT	SED ON SURVEY AGED SUBDIVISION	1ARKS:					
					RIVEF	RWALK RELEAS	SE 33
					50 (Excl Reser	ves & Lot X) R	elease 33 Land Area: 2 . 801h
LEGEND: A – AP	PURTENANT EASEMENT E – ENCUM	EA IBERING EASEM		INFORMATI	I <mark>ON</mark> EASEMENT (ROA	AD)	
EASEMENT REFERENCE	PURPOSE	WIDTH (METRES)	OR	IGIN		LAND BENEFITED/II	N FAVOUR OF
E-1	SEWERAGE	SEE PLAN	THIS PL	AN	GRE	EATER WESTERN WATER CORPORATION	
E-3	DRAINAGE SEWERAGE	3	PS842937Q			NDHAM CITY COUNCIL EATER WESTERN WATER CORPORATION	
E-4	SEWERAGE	2	PS84293	37Q	GRE	ATER WESTERN WATER	R CORPORATION
E-5	DRAINAGE	2	PS84293	37Q	WYN	IDHAM CITY COUNCIL	
E-6	DRAINAGE SEWERAGE	SEE PLAN	THIS PL	AN		IDHAM CITY COUNCIL ATER WESTERN WATEI	R CORPORATION
E-7	DRAINAGE	2	PS84293	365	WYN	IDHAM CITY COUNCIL	
	SURVEY PTY LTD	REF: 3936F	 2533	VERSION: 6	(16-05-2023)	ORIGINAL SHEET SIZE: A3	SHEET 1 OF 7
LAND SURVEYORS TOWN PLANNERS DEVELOPMENT CONSULTANTS Digitally signed by: James Sprott, Licensed Surveyor,							

E-3	DRAINAGE SEWERAGE	3	PS842937Q		WYNDHAM CITY COUNCIL GREATER WESTERN WATER CORPORATION	
E-4	SEWERAGE	2	PS842937Q	GRE	GREATER WESTERN WATER CORPORATION	
E-5	DRAINAGE	2	PS842937Q	WYN	WYNDHAM CITY COUNCIL	
E-6	DRAINAGE SEWERAGE	SEE PLAN	THIS PLAN		YNDHAM CITY COUNCIL REATER WESTERN WATER CORPORATION	
E-7	DRAINAGE	2	PS842936S	WYNDHAM CITY COUNCIL		
CR	A SURVEY PTY LTD	REF: 3936P	VERSION: 6	(16-05-2023)	ORIGINAL SHEET SIZE: A3	SHEET 1 OF 7
LAND SURVEYORS TOWN PLANNERS DEVELOPMENT CONSULTANTS		Digitally signed by: James Sprott, Licensed Surveyor, Surveyor's Plan Version (6),		Surveyor,		
	'346 Belmore Roadoffice@crsurvey.com.auwyn Vic 3103Tel: 03 9890 0933		16/05/2023, SPEAR Ref: S168156P			

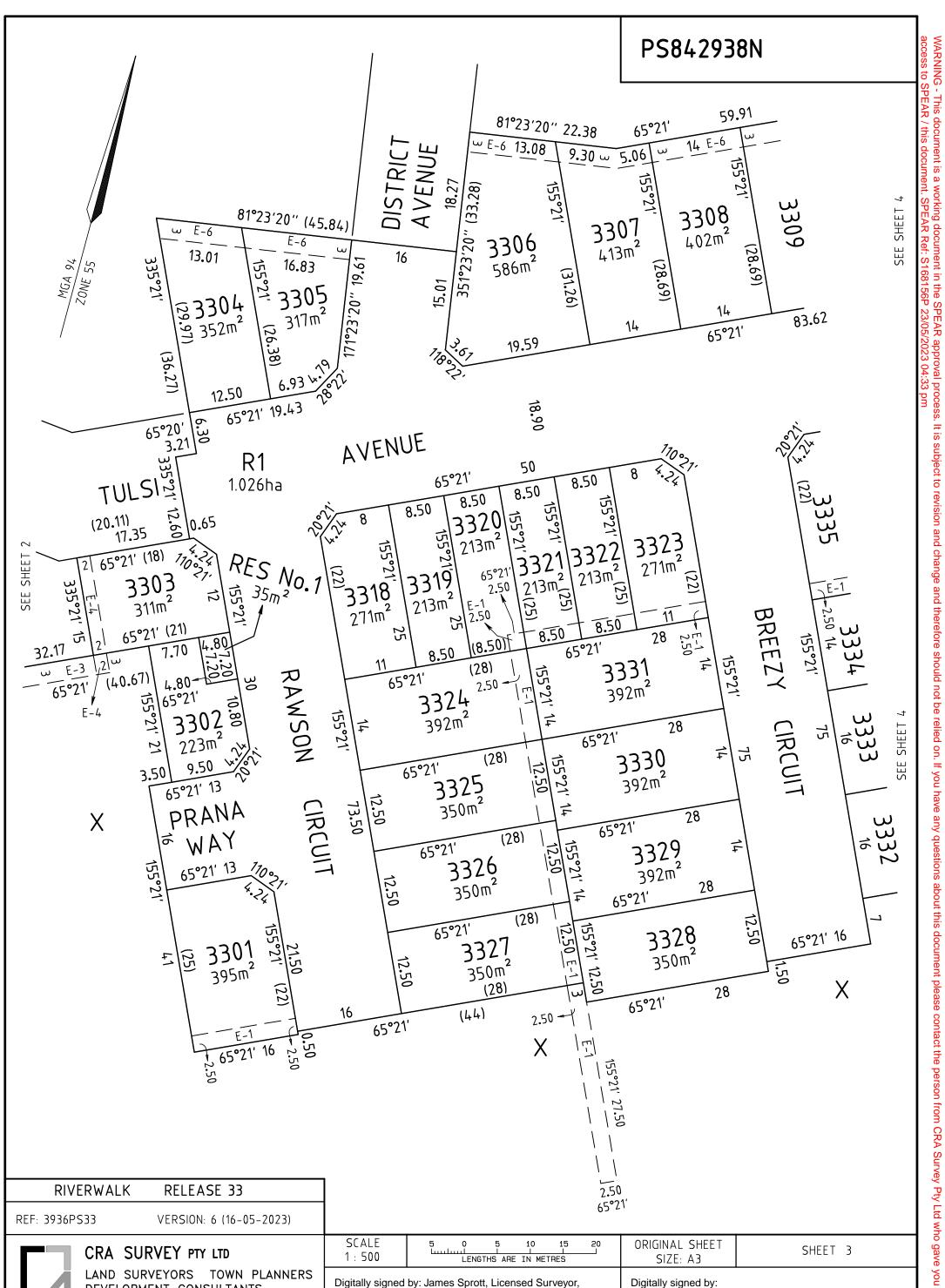


PS842938N

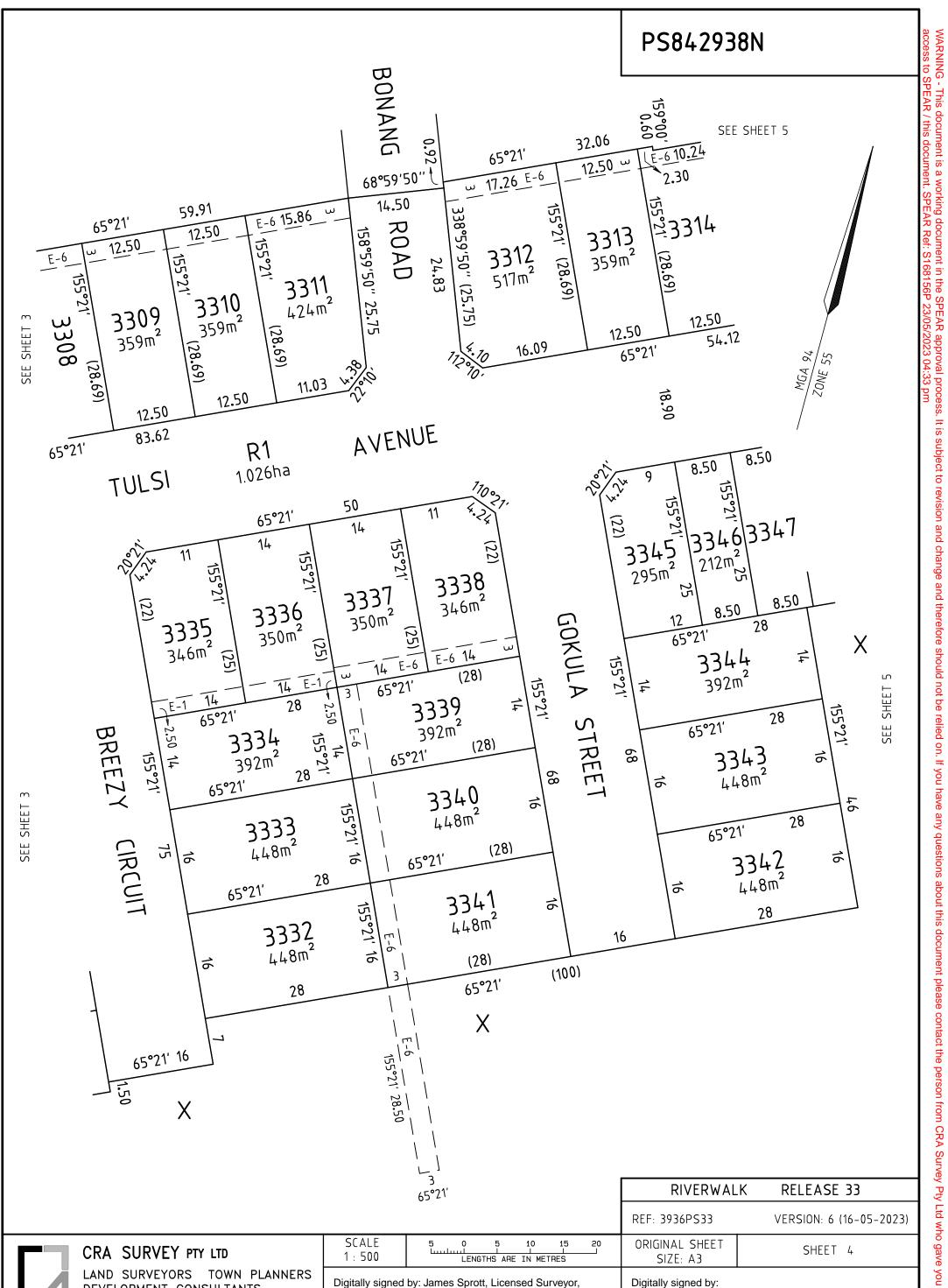


RIVERWALK RELEASE 33 ORIGINAL SHEET SHEET 2 SIZE: A3 SHEET 2 Digitally signed by: Wyndham City Council, 23/05/2023, SPEAR Ref: S168156P

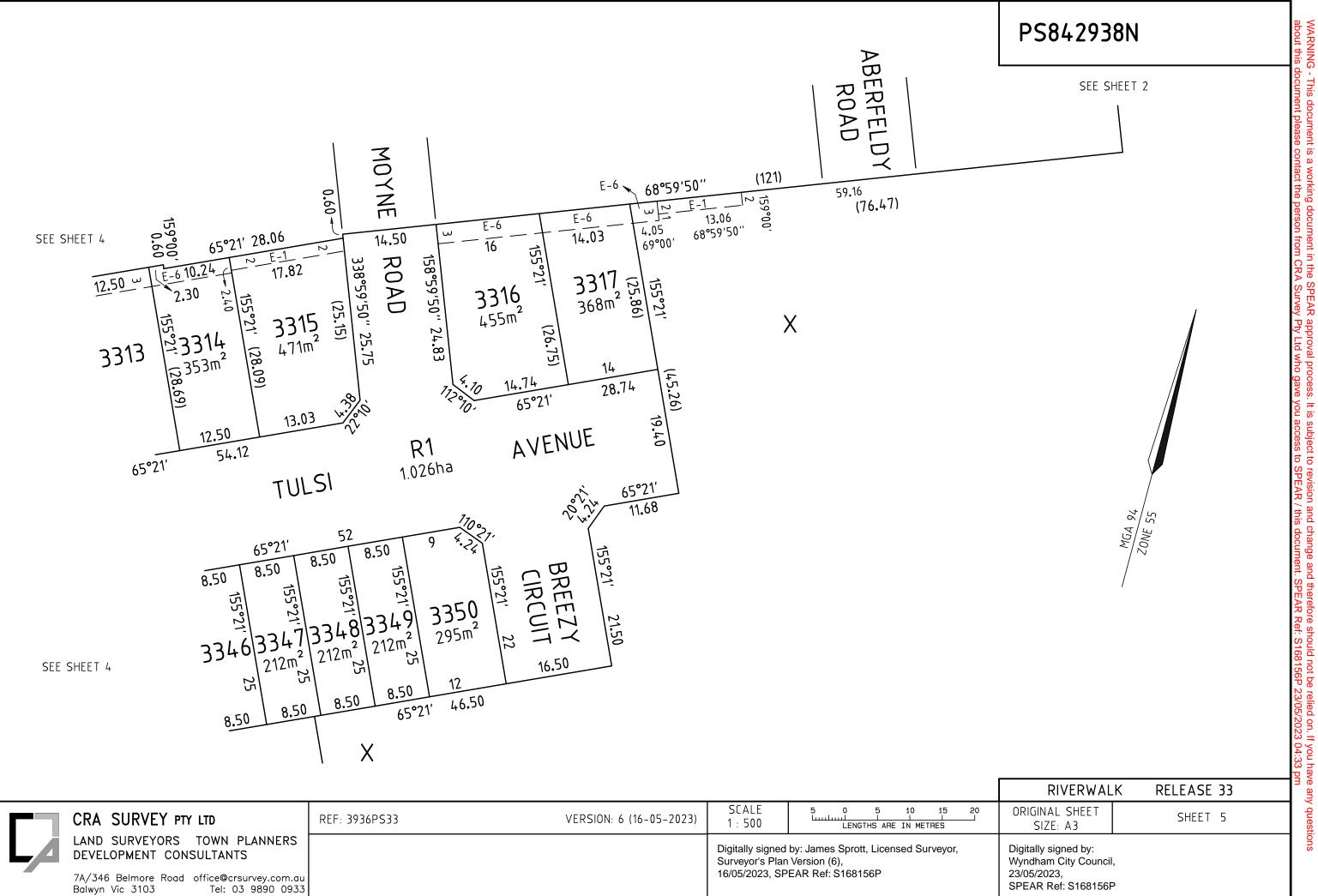
WARNING - This document is a working document in the SPEAR approval process. It is subject to revision and change and therefore should not be relied on. If you have any questions about this document please contact the person from CRA Survey Pty Ltd who gave you access to SPEAR / this document. SPEAR Ref: S168156P 23/05/2023 04:33 pm



E-1 , 65°21' 16	65°21	X E-1 155°21' 21.20 		
RIVERWALK RELEASE 33		2.50)	
REF: 3936PS33 VERSION: 6 (16-05-2023)		65°2	.1	
CRA SURVEY PTY LTD	SCALE 1 : 500	5 0 5 10 15 20 LINGTHS ARE IN METRES	ORIGINAL SHEET SIZE: A3	SHEET 3
LAND SURVEYORS TOWN PLANNERS DEVELOPMENT CONSULTANTS 7A/346 Belmore Road office@crsurvey.com.au Balwyn Vic 3103 Tel: 03 9890 0933	Surveyor's Plan 16/05/2023, SP	by: James Sprott, Licensed Surveyor, v Version (6), PEAR Ref: S168156P	Digitally signed by: Wyndham City Council 23/05/2023, SPEAR Ref: S168156F	



65°21' 16	155°21' 28.50			
		5 65°21'	RIVERWAL	.K RELEASE 33
			REF: 3936PS33	VERSION: 6 (16-05-2023)
CRA SURVEY PTY LTD	SCALE 1 : 500	5 0 5 10 15 20 LENGTHS ARE IN METRES	ORIGINAL SHEET SIZE: A3	SHEET 4
LAND SURVEYORS TOWN PLANNERS DEVELOPMENT CONSULTANTS 7A/346 Belmore Road office@crsurvey.com.au Balwyn Vic 3103 Tel: 03 9890 0933	Surveyor's Plan 16/05/2023, SP	by: James Sprott, Licensed Surveyor, Version (6), PEAR Ref: S168156P	Digitally signed by: Wyndham City Council 23/05/2023, SPEAR Ref: S168156F	



	CRA SURVEY PTY LTD	REF: 3936PS33	VERSION: 6 (16-05-2023)	1 : 500	LENGTHS ARE IN METRES
LA	LAND SURVEYORS TOWN PLANNERS DEVELOPMENT CONSULTANTS			Surveyor's Plan	
	7A/346 Belmore Road office@crsurvey.com.au Balwyn Vic 3103 Tel: 03 9890 0933			16/05/2023, SP	EAR Ref: S168156P

CREATION OF RESTRICTION "A"

LAND BURDENED AND LAND BENEFITED: REFER TO TABLE 1

DESCRIPTION OF RESTRICTION

The registered proprietor or proprietors for the time being of any burdened lot on this plan to which this restriction applies shall not build or permit to be built or remain on the lot any building other than a building which has been constructed in accordance with endorsed memorandum of common provisions registered in dealing no <u>AA8783</u> which memorandum of common provisions is incorporated into this plan.

This restriction shall cease to have affect 10 years after the date of registration of this plan.

CREATION OF RESTRICTION "B"

LAND BURDENED AND LAND BENEFITED: REFER TO TABLE 1

DESCRIPTION OF RESTRICTION

The registered proprietor or proprietors for the time being of any burdened lot must not:

- B1 build or erect or permit to be built or erected or remain on the burdened lot or any part of it, any building or structure other than a building or structure which has been constructed in accordance with plans, drawings, designs and specifications which have first been approved in writing by Development Victoria ABN 61 868 774 623 in accordance with Development Victoria's Riverwalk Design Requirements and Controls as amended from time to time;
- B2 erect or allow any signs to remain on the burdened lot other than the following:
 - B2.1 where a dwelling constructed on the burdened lot has been completed and is offered for sale (but not if the burdened lot remains vacant or the dwelling is partly completed and is offered for sale) any real estate agent's "for sale" sign not exceeding 2.4 metres x 1.8 metres; or
 - B2.2 during the period of construction of a dwelling on the burdened lot signs of builders and tradespersons who are carrying out construction work on the burdened lot;
- B3 use the burdened lot or any part of it as a display home except with Development Victoria's prior written consent.

Restriction B shall cease to have affect 10 years after the date of registration of this plan.

R	IVERWALK RELEASE 33				
	CRA SURVEY PTY LTD	REF: 3936PS33	VERSION: 6 (16-05-2023)	ORIGINAL SHEET SIZE: A3	SHEET 6
	LAND SURVEYORS TOWN PLANNERS DEVELOPMENT CONSULTANTS	Digitally signed by: James Sp Surveyor's Plan Version (6),	prott, Licensed Surveyor,	Digitally signed by: Wyndham City Council	,
	7A/346 Belmore Road office@crsurvey.com.au Balwyn Vic 3103 Tel: 03 9890 0933	16/05/2023, SPEAR Ref: S168156P		23/05/2023, SPEAR Ref: S168156F	5

TABLE 1

LAND BURDENED AND LAND BENEFITED - REFER RESTRICTIONS "A" AND "B"

CREATION OF RESTRICTION

BURDENED LOT No	BENEFITING LOTS
3302	3303
3303	3302
3304	3305
3305	3304
3306	3307
3307	3306, 3308
3308	3307, 3309
3309	3308, 3310
3310	3309, 3311
3311	3310
3312	3313
3313	3312, 3314
3314	3313, 3315
3315	3314
3316	3317
3317	3316
3318	3319, 3324
3319	3318, 3320, 3324
3320	3319, 3321, 3324
3321	3320, 3322, 3331
3322	3321, 3323, 3331
3323	3322, 3331
3324	3318, 3319, 3320, 3325, 3331
3325	3324, 3326, 3330

BURDENED LOT No	BENEFITING LOTS
3326	3325, 3327, 3329, 3330
3327	3326, 3328, 3329
3328	3327, 3329
3329	3326, 3327, 3328, 3330
3330	3325, 3326, 3329, 3331
3331	3324, 3330, 3321, 3322, 3323
3332	3333, 3341
3333	3332, 3334, 3340
3334	3333, 3335, 3336, 3339
3335	3334, 3336
3336	3334, 3335, 3337
3337	3336, 3338, 3339
3338	3337, 3339
3339	3334, 3337, 3338, 3340
3340	3333, 3339, 3341
3341	3332, 3340
3342	3343
3343	3342, 3344
3344	3343, 3345, 3346, 3347
3345	3344, 3346
3346	3344, 3345, 3347
3347	3344, 3346, 3348
3348	3347, 3349
3349	3348, 3350
3350	3349

R	RIVERWALK RELEASE 33				
	CRA SURVEY PTY LTD	REF: 3936PS33	VERSION: 6 (16-05-2023)	ORIGINAL SHEET SIZE: A3	SHEET 7
	LAND SURVEYORS TOWN PLANNERS DEVELOPMENT CONSULTANTS	16/05/2023, SPEAR Ref: S168156P		Digitally signed by: Wyndham City Council	,
	7A/346 Belmore Road office@crsurvey.com.au Balwyn Vic 3103 Tel: 03 9890 0933			23/05/2023, SPEAR Ref: S168156P	