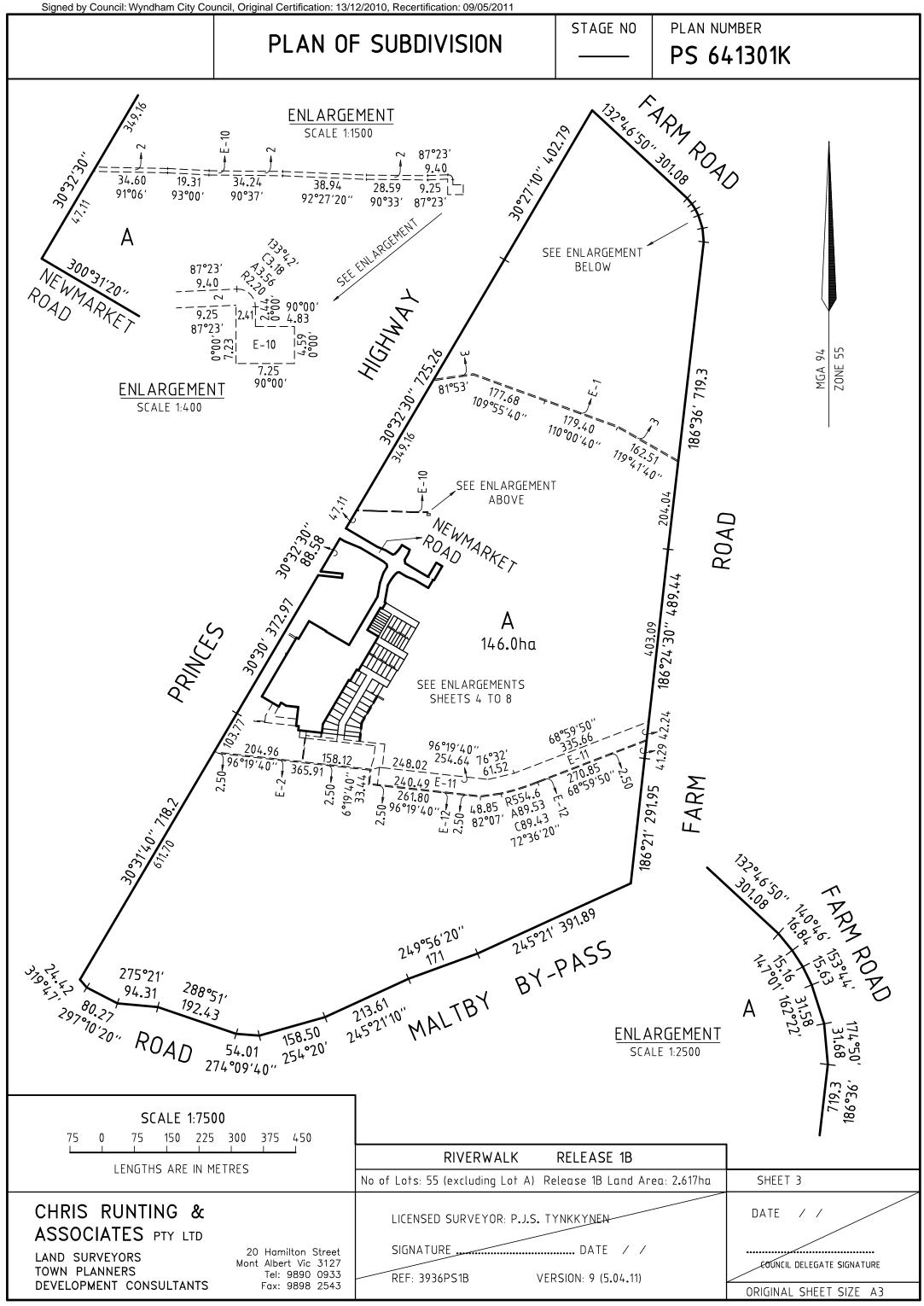
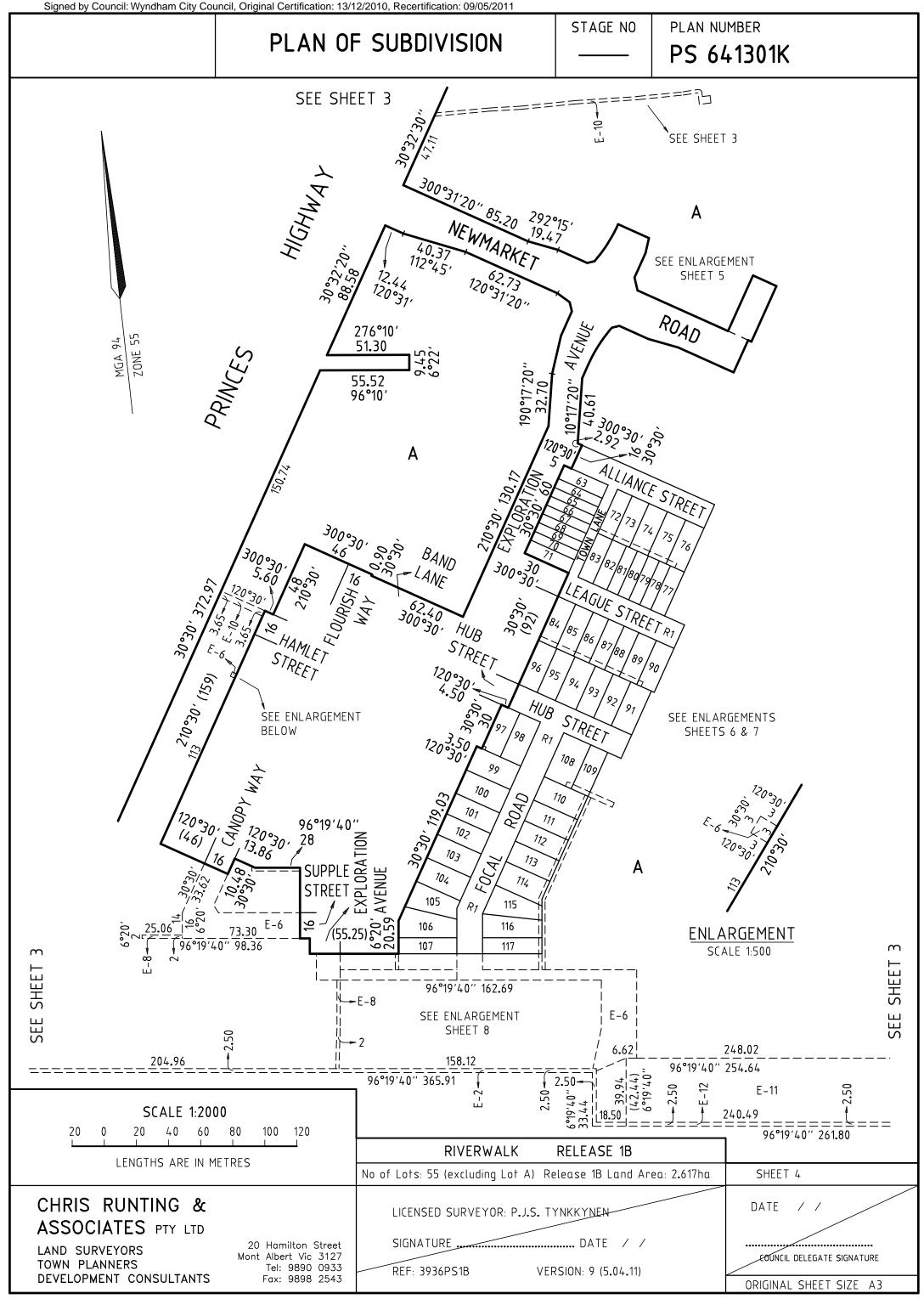
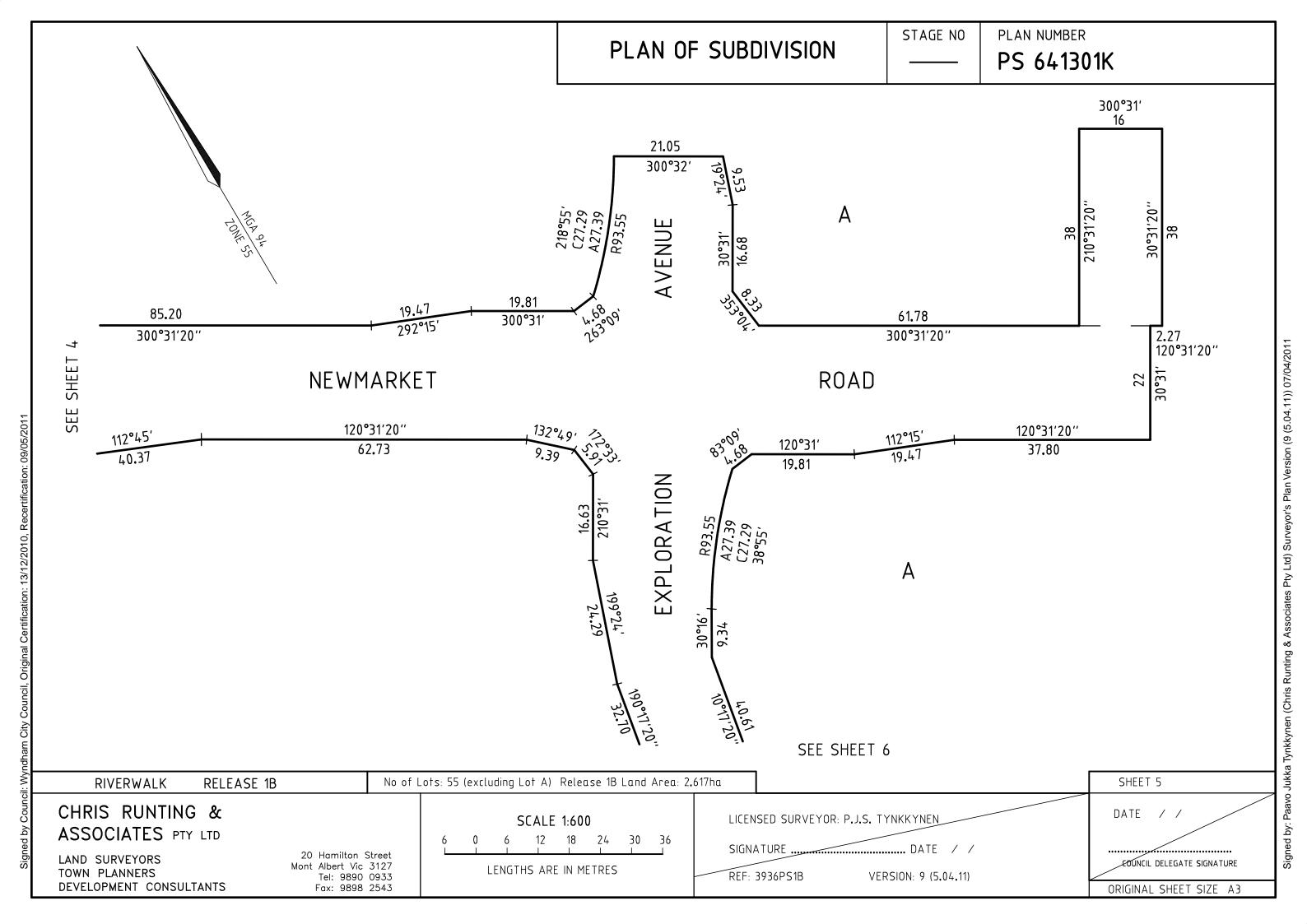
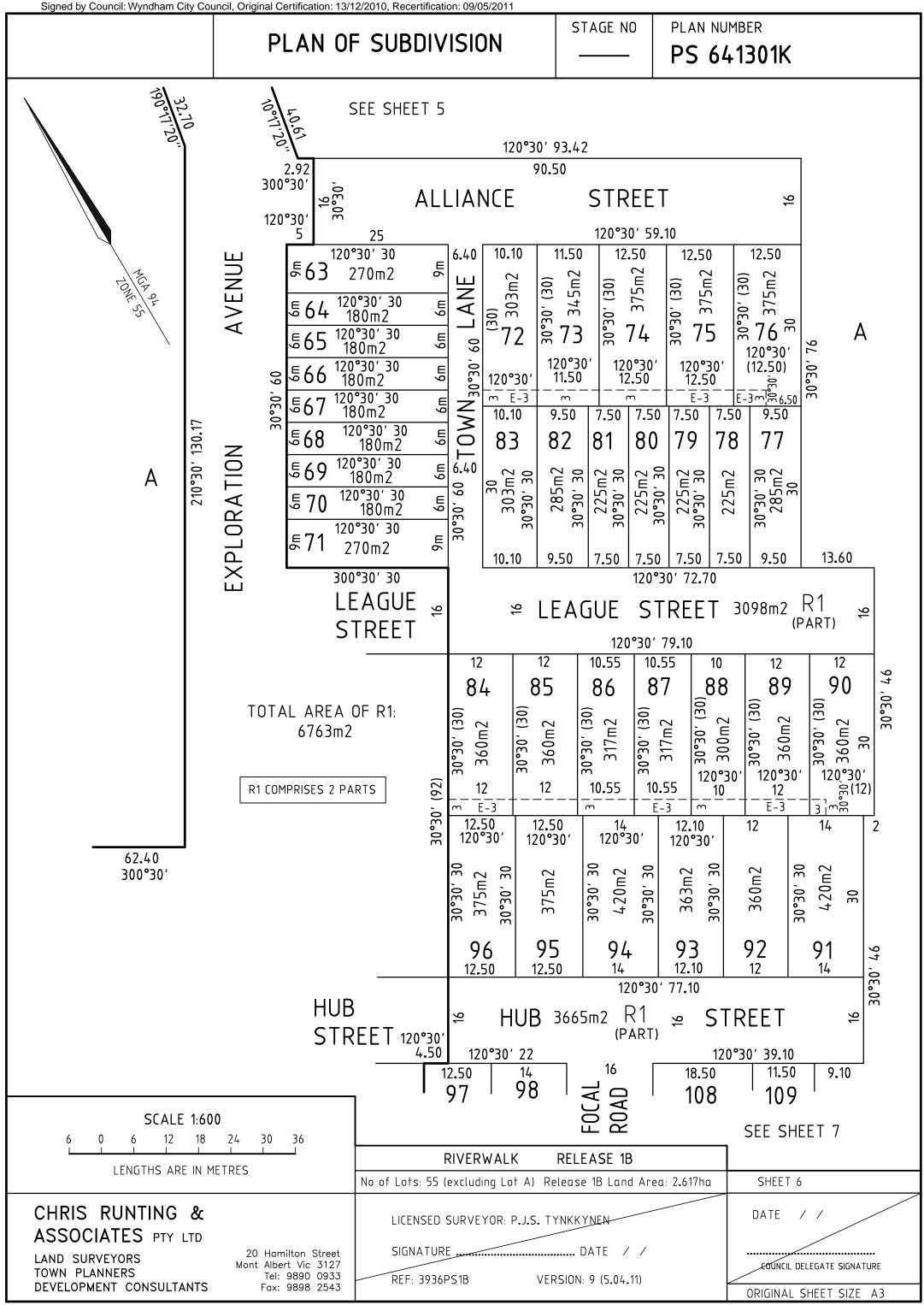
Signed by Council: Wyndham City Council	cil, Original Certification: 13/	·		ı		
PLAN OF S	SUBDIVISION	STAGE NO	EDITION		N NUMBER 641301K	
WERRIBEE 30 MGA CO-ORDINATES: E 292 760	2 10A (PART) 7A, 8A & 9A PT) SECTION 7 T) SECTION 8 LOT X HIGHWAY & MALTBY B	COUNCIL N (1) THIS F (2) THIS DATE (3) THIS SUBDI OPEN SF (A) A REI SUBDI (B) THE F (C) THE F COUNCIL S	QUIREMENT FOR PUBLIC OVISION ACT 1988 HAS NOT REQUIREMENT HAS BEEN SEQUIREMENT IS TO BE SA	UNCIL SECTION 6 OF THE SEC. 11(7) OF THE ON UNDER SECTION PLIANCE ISSUED UIT PEN SPACE UNDER T BEEN MADE SATISFIED	REF: SUBDIVISION ACT 1988. SUBDIVISION ACT 1988. I 6 / / NDER SECTION 21 OF THE SECTION 18 OF THE	
OF LAND IN PLAN ZONE 55 VESTING OF ROADS (IDENTIFIER C	OR RESERVES OUNCIL/BODY/PERSON /YNDHAM CITY COUNCIL	RE-CERTII COUNCIL E COUNCIL S	/	OF THE SUBDIVISI	DN ACT 1988	
		NOTATIONS				
DEPTH LIMITATION: DOES NOT APPLY THIS IS A SPEAR PLAN STAGING: THIS IS NOT A STAGED SUBDIVISION PLANNING PERMIT NO: SURVEY: THIS PLAN IS BASED ON SURVEY (FOR THIS SURVEY HAS BEEN CONNECTED IN PROCLAIMED SURVEY AREA NUM	PS 636838S) D TO PERMANENT MARK	:S:	ON PS 636838S A AND NOT SHOWN	T OF EASEMENT E- AND CREATED IN P ON THIS PLAN. EASEMENT REN COUNCIL T No. CLUSIVE) HAVE		
	EACEMENT IN	IFORMA TION		RIVERWALK	RELEASE 1B	
LEGEND: A - APPURTENANT EAS	EASEMENT IN		CUMBERING EASEMENT (R	OAD)	LRS USE ONLY STATEMENT OF COMPL	LIANCE
EASEMENT REFERENCE PURPOSE	WIDTH (METRES) 0	PRIGIN	LAND BENEFITED/IN FAV	OUR OF	EXEMPTION STATEMENT RECEIVED	NT
		SEE SHEET 2			LRS USE ONLY PLAN REGISTERED TIME DATE // ASSISTANT REGISTRAR OF	TITLES
CHRIS RUNTING & ASSOCIATES PTY LTD LAND SURVEYORS TOWN PLANNERS DEVELOPMENT CONSULTANTS	20 Hamilton Street Mont Albert Vic 3127 Tel: 9890 0933 Fax: 9898 2543	LICENSED SURVE SIGNATURE: DIGI REF: 3936PS1B	OR: P.J.S. TYNKKYNEN TALLY SIGNED VERSION: 9 (5	.04.11)	DATE / / COUNCIL DELEGATE SIGNAT ORIGINAL SHEET SIZ	TURE

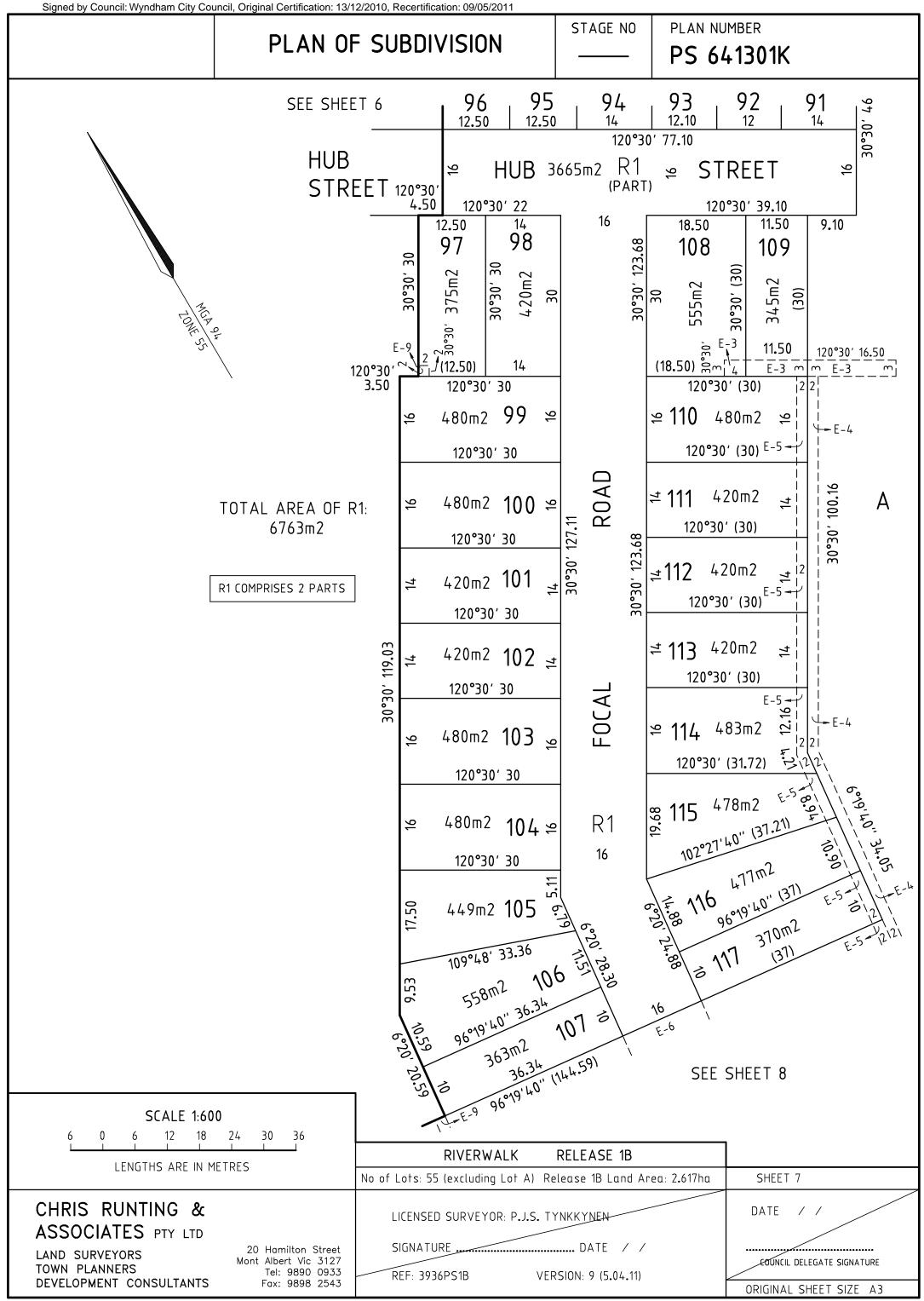
Signed by	Council: Wyndham City Cou	uncil, Original Certification:	13/12/2010, Recertification: 09/05/		
					PLAN NUMBER PS 641301K
		=			
			T INFORMATION		
LEGEND	: A – APPURTENANT I	EASEMENT E - ENCU	MBERING EASEMENT R - E	NCUMBERING EASEMENT (ROAD)
EASEMENT REFERENCE	PURPOSE	WIDTH (METRES)	ORIGIN	LAND BENEFITED/IN FAVO	JR OF
E-1	SEWERAGE	3	PS412756U	CITY WEST WATER LIMITED	
E-2	SEWERAGE	2.50	PS636838S	CITY WEST WATER LIMITED	
E-3	DRAINAGE SEWERAGE	3	THIS PLAN THIS PLAN	WYNDHAM CITY COUNCIL CITY WEST WATER LIMITED	
E-4	SEWERAGE	2	THIS PLAN	CITY WEST WATER LIMITED	
E-5	DRAINAGE	2	THIS PLAN	WYNDHAM CITY COUNCIL	
E-6	DRAINAGE SEWERAGE	SEE PLAN SEE PLAN	PS636838S PS636838S	WYNDHAM CITY COUNCIL CITY WEST WATER LIMITED	
E-7	DRAINAGE	SEE PLAN	PS636838S	WYNDHAM CITY COUNCIL	
E-8	SEWERAGE	2	PS636838S	CITY WEST WATER LIMITED	
E-9	DRAINAGE	2	PS636838S	WYNDHAM CITY COUNCIL	
E-10	POWERLINE	SEE PLAN	PS636838S - SEC 88 ELECTRICITY INDUSTRY ACT 2000	POWERCOR AUSTRALIA LTI	
E-11	DRAINAGE	SEE PLAN	PS 636838S	MELBOURNE WATER CORPO	RATION
E-12	SEWERAGE DRAINAGE	2 . 50 2 . 50	PS 636838S PS 636838S	CITY WEST WATER LIMITED MELBOURNE WATER CORPO	
			RIVERWALK RELEASE 1B		- 2747L - CUEET 2
CHRIS RUNTING & ASSOCIATES PTY LTD LAND SURVEYORS TOWN PLANNERS DEVELOPMENT CONSULTANTS 20 Hamilton Street Mont Albert Vic 3127 Tel: 9890 0933 Fax: 9898 2543		Mont Albert Vic 3127	No of Lots: 55 (excluding Lot A) Release 1B Land Area: 2.617ha LICENSED SURVEYOR: P.J.S. TYNKKYNEN SIGNATURE DATE // REF: 3936PS1B VERSION: 9 (5.04.11)		DATE / / COUNCIL DELEGATE SIGNATURE ORIGINAL SHEET SIZE A3
Cinn - II	Deeve Julie Toolie - (O	hair Danstin a Q Arrani (. 5	Oty Ltd) Surveyer's Plan Varsian (0	(F. 0.4.44)\ 0.7/0.4/0.044	OMMINAL SHEET SIZE AS

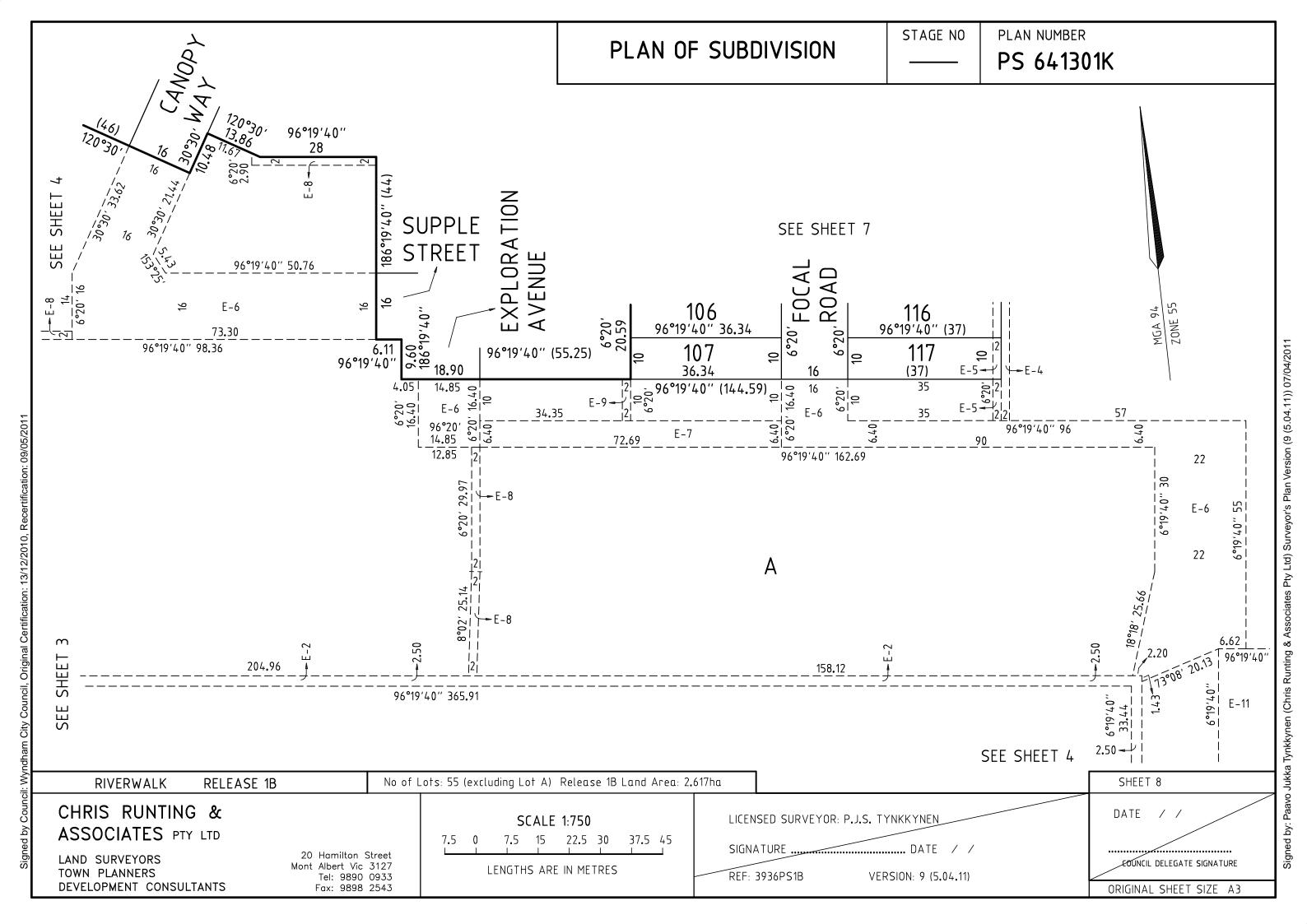












PLAN OF SUBDIVISION

STAGE NO

PLAN NUMBER

PS 641301K

CREATION OF RESTRICTION "A"

LAND BURDENED AND LAND BENEFITED: REFER TO TABLE 1

DESCRIPTION OF RESTRICTION

The registered proprietor or proprietors for the time being of any burdened lot on this plan to which this restriction applies shall not build or permit to be built or remain on the lot any building other than a building which has been constructed in accordance with endorsed memorandum of common provisions registered in dealing no ______ which memorandum of common provisions is incorporated into this plan.

This restriction shall cease to have affect 10 years after the date of registration of this plan.

CREATION OF RESTRICTION "B"

LAND BURDENED AND LAND BENEFITED: REFER TO TABLE 1

DESCRIPTION OF RESTRICTION

The registered proprietor or proprietors for the time being of any burdened lot must not:

- build or erect or permit to be built or erected or remain on the burdened lot or any part of it, any building or structure other than a building or structure which has been constructed in accordance with plans, drawings, designs and specifications which have first been approved in writing by Victorian Urban Development Authority ABN 61 868 774 623 ("VicUrban") in accordance with VicUrban's Riverwalk Design Requirements and Controls as amended from time to time;
- B2 erect or allow any signs to remain on the burdened lot other than the following:
 - B2.1 where a dwelling constructed on the burdened lot has been completed and is offered for sale (but not if the burdened lot remains vacant or the dwelling is partly completed and is offered for sale) any real estate agent's "for sale" sign not exceeding 2.4 metres x 1.8 metres; or
 - B2.2 during the period of construction of a dwelling on the burdened lot signs of builders and tradespersons who are carrying out construction work on the burdened lot;
- B3 use the burdened lot or any part of it as a display home except with VicUrban's prior written consent.

Restriction B shall cease to have affect 10 years after the date of registration of this plan.

RIVERWALK RELEASE 1B No of Lots: 55 (excluding Lot A) Release 1B Land Area: 2.617ha SHEET 9 CHRIS RUNTING & DATE / / LICENSED SURVEYOR: P.J.S. TYNKKYNEN ASSOCIATES PTY LTD SIGNATURE. _____ DATE / / 20 Hamilton Street LAND SURVEYORS EOUNCIL DELEGATE SIGNATURE Mont Albert Vic 3127 TOWN PLANNERS REF: 3936PS1B Tel: 9890 0933 VERSION: 9 (5.04.11) DEVELOPMENT CONSULTANTS Fax: 9898 2543 ORIGINAL SHEET SIZE A3

PLAN OF SUBDIVISION

STAGE NO

PLAN NUMBER

PS 641301K

CREATION OF RESTRICTION "C"

UPON REGISTRATION OF THIS PLAN OF SUBDIVISION THE FOLLOWING RESTRICTION IS CREATED

LAND BURDENED AND LAND BENEFITED:

LAND TO BE BURDENED:

Lots 63 to 117 (inclusive)

LAND TO BENEFIT:

Lot F on Plan of Subdivision number PS636838S

DESCRIPTION OF RESTRICTION

The registered proprietor or proprietors for the time being of a burdened lot:

- 1. shall not develop a burdened lot, permit a burdened lot to be developed or permit a burdened lot to remain developed, other than in accordance with the VicUrban Fibre To The Home Building Guidelines; and
- 2. must not occupy a dwelling on a burdened lot and must not obtain or procure an Occupancy Permit under the Building Act 1993 (Vic) for a dwelling on a burdened lot, prior to VicUrban issuing a Fibre To The Home compliance certificate in respect of the dwelling on the burdened lot.

This restriction applies for the period from the date of registration of this Plan of Subdivision until the date that is 10 years after the issuing of an Occupancy Permit under the Building Act 1993 (Vic) in respect of the dwelling on the burdened lot.

RIVERWALK RELE	ASE 1B			
No of Lots: 55 (excluding Lot A)				
Release 1B Land Area: 2.617ha				SHEET 10
CHRIS RUNTING & ASSOCIATES PTY LTD		LICENSED SURVEYOR		DATE //
LAND SURVEYORS TOWN PLANNERS DEVELOPMENT CONSULTANTS	20 Hamilton Street Mont Albert Vic 3127 Tel: 9890 0933 Fax: 9898 2543	SIGNATURE	VERSION: 9 (5.04.11)	ORIGINAL SHEET SIZE A3

PLAN OF SUBDIVISION

STAGE NO

PLAN NUMBER

PS 641301K

TABLE 1 LAND BURDENED AND LAND BENEFITED - REFER RESTRICTIONS "A" AND "B"

CREATION OF RESTRICTION

DUDDENED LOT No	DEMERITING LOTS
BURDENED LOT No	BENEFITING LOTS
63	64
64	63,65
65	64,66
66	65,67
67	66, 68
68	67, 69
69	68, 70
70	69,71
71	70
72	73,83
73	72, 74, 81, 82
74	73, 75, 80, 81
75	74, 76, 78, 79, 80
76	75, 77, 78
77	76, 78
78	75, 76, 77, 79
79	75, 78, 80
80	74, 75, 79, 81
81	73, 74, 80, 82
82	73, 81, 83
83	72, 82
84	85,96
85	84, 86, 95, 96
86	85, 87, 94, 95
87	86, 88, 93, 94
88	87, 89, 92, 93
89	88, 90, 91, 92
90	89, 91

89, 90, 92
88, 89, 91, 93
87, 88, 92, 94
86, 87, 93, 95
85, 86, 94, 96
84, 85, 95
98, 99
97,99
97, 98, 100
99, 101
100, 102
101, 103
102, 104
103, 105
104, 106
105, 107
106
109, 110
108, 110
108, 109, 111
110, 112
111, 113
112, 114
113, 115
114, 116
115, 117
116

RELEASE 1B RIVERWALK No of Lots: 55 (excluding Lot A) Release 1B Land Area: 2.617ha CHRIS RUNTING & ASSOCIATES PTY LTD 20 Hamilton Street LAND SURVEYORS

TOWN PLANNERS

DEVELOPMENT CONSULTANTS

Mont Albert Vic 3127 Tel: 9890 0933 Fax: 9898 2543

LICENSED SURVEYOR: P.J.S. TYNKKYNEN SIGNATURE DATE / /

VERSION: 9 (5.04.11)

REF: 3936PS1B

SHEET 11 DATE / / COUNCIL DELEGATE SIGNATURE ORIGINAL SHEET SIZE A3