PLAN OF SUBDIVISION **EDITION 1** PS 735719Y Council Name: Wyndham City Council LOCATION OF LAND Council Reference Number: WYS3512/15 PARISH: MAMBOURIN Planning Permit Reference: WYP6793/13 TOWNSHIP: WERRIBEE SPEAR Reference Number: S077691C CROWN ALLOTMENTS: 22A (PART) & 10A (PART) Certification This plan is certified under section 6 of the Subdivision Act 1988 PARISH: MAMBOURIN CROWN ALLOTMENTS: 4A, 5A, 6A, 7A, 8A & 9A Public Open Space CROWN ALLOTMENT: H (PART) SECTION 7 A requirement for public open space under section 18 of the Subdivision Act 1988 Has not been made at Certification Digitally signed by: Annette Susan Monk for Wyndham City Council on 05/06/2017 TITLE REFERENCE: VOL 11870 FOL 404 LAST PLAN REF: PS 744065V LOT Q POSTAL ADDRESS : CNR PRINCES HIGHWAY & MALTBY BYPASS (at time of subdivision) WERRIBEE MGA 94 CO-ORDINATES: 293 030 ZONE 55 GDA 94 (of approx centre of land in plan) N 5 800 650 VESTING OF ROADS OR RESERVES NOTATIONS COUNCIL/BODY/PERSON **IDENTIFIER** OTHER PURPOSE OF PLAN: WYNDHAM CITY COUNCIL ROAD R1 TO REMOVE EASEMENT E-21 (PART) ROAD R2 WYNDHAM CITY COUNCIL ON PS 744065V AND CREATED IN PS 744065V AND AFFECTING ROAD R1 ON THIS PLAN. RESERVE No.1 POWERCOR AUSTRALIA LTD TO REMOVE EASEMENT E-23 (PART) ON PS 744065V AND CREATED IN PS 744065V AND AFFECTING ROADS R1 & R2 ON THIS PLAN. TO REMOVE EASEMENT E-5 (PART) ON PS 744065V AND CREATED IN PS 744065V NOTATIONS AND AFFECTING ROAD R1 ON THIS PLAN. **DEPTH LIMITATION:** DOES NOT APPLY GROUNDS FOR EASEMENT REMOVAL: SURVEY: BY AGREEMENT OF ALL INTERESTED PARTIES UNDER THIS PLAN IS BASED ON SURVEY (PS 636838S) SECTION 6(1)(k) OF THE SUBDIVISION ACT 1988 STAGING: THIS IS NOT A STAGED SUBDIVISION PLANNING PERMIT NO: WYP6793/13 THIS SURVEY HAS BEEN CONNECTED TO PERMANENT MARKS: IN PROCLAIMED SURVEY AREA NUMBER: RIVERWALK RELEASE 12 No. of Lots: 43 (excluding Lot P) Release 12 Land Area: 2.705ha EASEMENT INFORMATION R - ENCUMBERING EASEMENT (ROAD) LEGEND: A - APPURTENANT EASEMENT E - ENCUMBERING EASEMENT EASEMENT WIDTH **PURPOSE** ORIGIN LAND BENEFITED/IN FAVOUR OF REFERENCE (METRES) SEE SHEET 2 ORIGINAL SHEET REF: 3936PS12 SHEET 1 OF 10 CRA SURVEY PTY LTD VERSION: 9 (2.06.17) SIZE: A3 LAND SURVEYORS TOWN PLANNERS Digitally signed by: James Sprott (CRA Survey Pty Ltd), DEVELOPMENT CONSULTANTS Surveyor's Plan Version (9 (2.06.17)), 02/06/2017 7A/346 Belmore Road office@crsurvey.com.au Balwyn Vic 3103 Tel: 03 9890 0933

PS 735719Y

EASEMENT INFORMATION

LEGEND: A - APPURTENANT EASEMENT E - ENCUMBERING EASEMENT R - ENCUMBERING EASEMENT (ROAD)

EASEMENT REFERENCE	PURPOSE	WIDTH (METRES)	ORIGIN	LAND BENEFITED/IN FAVOUR OF
E-1	SEWERAGE	3	PS 412756U	CITY WEST WATER LIMITED
E-2	SEWERAGE DRAINAGE	SEE PLAN SEE PLAN	PS 744065V PS 744065V	CITY WEST WATER CORPORATION WYNDHAM CITY COUNCIL
E-5	DRAINAGE	2	PS 744065V	WYNDHAM CITY COUNCIL
E-10	POWERLINE	SEE PLAN	PS 636838S - SEC 88 ELECTRICITY INDUSTRY ACT 2000	POWERCOR AUSTRALIA LTD
E-21	SEWERAGE DRAINAGE	SEE PLAN SEE PLAN	PS 744065V PS 744065V	CITY WEST WATER CORPORATION WYNDHAM CITY COUNCIL
E-22	DRAINAGE	SEE PLAN	THIS PLAN	WYNDHAM CITY COUNCIL
E-23	SEWERAGE	SEE PLAN	PS 744065V	CITY WEST WATER CORPORATION
E-28	SEWERAGE DRAINAGE	SEE PLAN SEE PLAN	THIS PLAN THIS PLAN	CITY WEST WATER CORPORATION WYNDHAM CITY COUNCIL
E-29	SEWERAGE	SEE PLAN	THIS PLAN	CITY WEST WATER CORPORATION
				RIVERWALK RELEASE 12



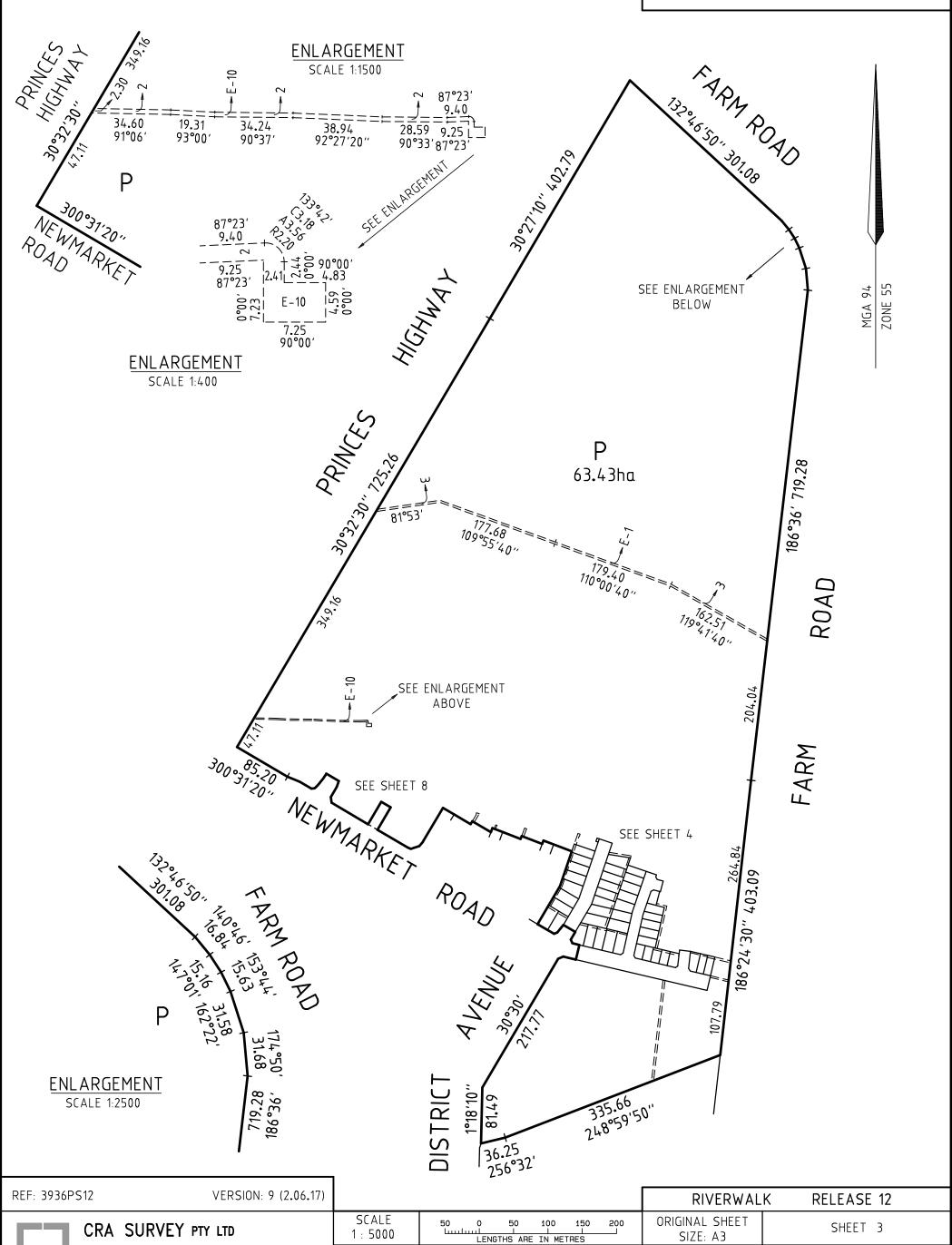
LAND SURVEYORS TOWN PLANNERS DEVELOPMENT CONSULTANTS

7A/346 Belmore Road office@crsurvey.com.au Balwyn Vic 3103 Tel: 03 9890 0933

02/06/2017

Digitally signed by: James Sprott (CRA Survey Pty Ltd), Surveyor's Plan Version (9 (2.06.17)),

PS 735719Y





CRA SURVEY PTY LTD

LAND SURVEYORS TOWN PLANNERS **DEVELOPMENT CONSULTANTS**

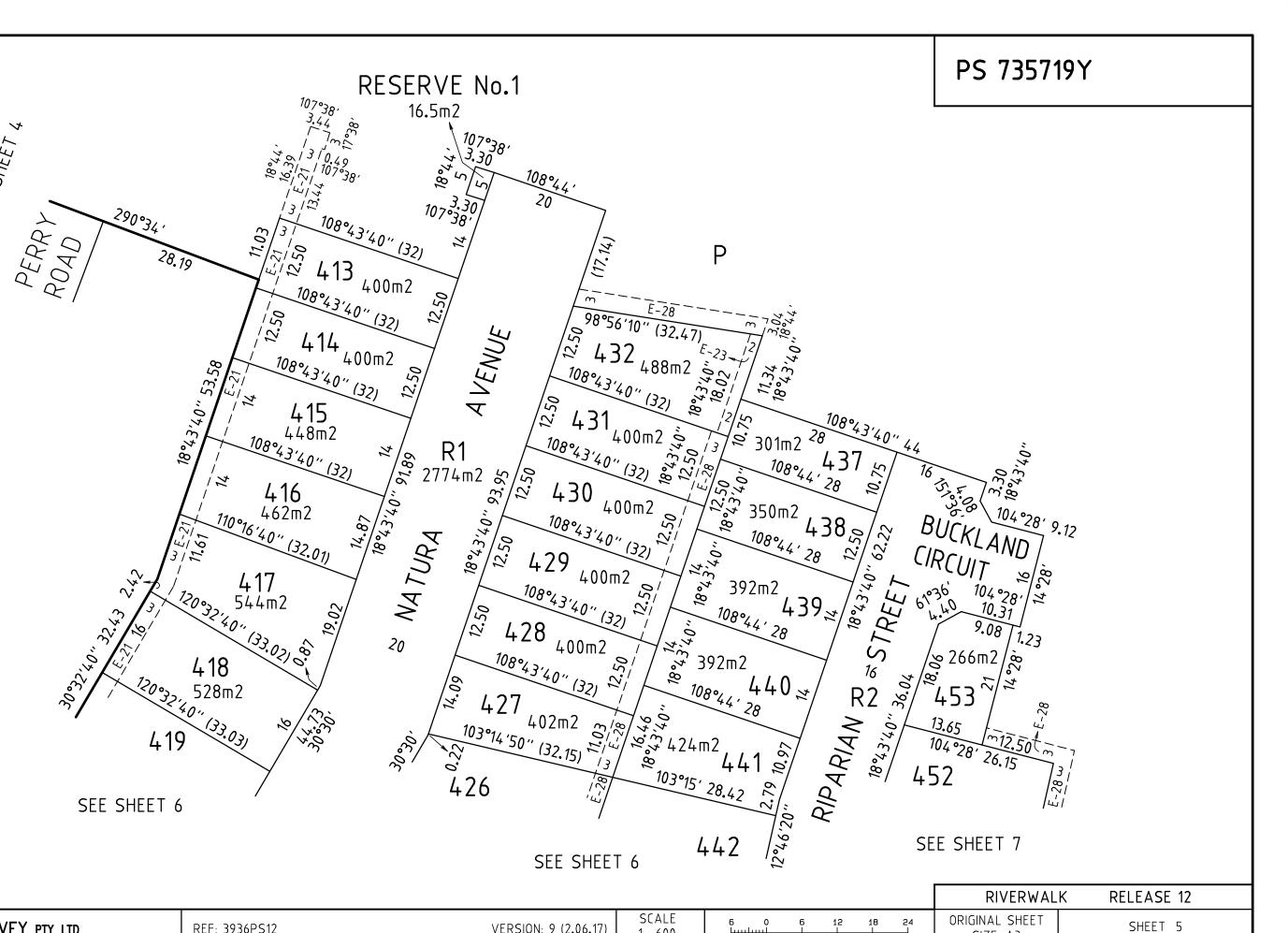
7A/346 Belmore Road office@crsurvey.com.au Balwyn Vic 3103 Tel: 03 9890 0933

1:5000 Digitally signed by: James Sprott (CRA Survey Pty Ltd), Surveyor's Plan Version (9 (2.06.17)),

02/06/2017

SHEET 3 SIZE: A3

PS 735719Y P SEE SHEET 8 RESERVE No.1 290°34, 44.19 SEE SHEET 3 SEE SHEETS 5 TO 7 413 AVENUE 414 432 415 SHEET 431 437 BUCKLAND -CIRCUIT NEWMARKET ROAD 245050 416 430 438 STREET SEE 429 417 439 R1 428 MYZM 440 /₄₅₃ 418 427 441 `BUCKLAND CIRCUIT 452 426 442 RIPARIAN 451 425 ROAD 450 443 449 424 447 446 445 448 444 SEE SHEETS 5 TO 7 103°15, 18.98 NEWMARKET 455 456_. 186°24′30″ 403.09 458 8.05, 459 460 196.36 103°14′50″ (215.34) ROAD SEE SHEETS 5 TO 7 R2 62.89 MGA 94 ZONE 55 FARM P 248°59'50" 335.66 36.25 256°32 REF: 3936PS12 VERSION: 9 (2.06.17) RELEASE 12 RIVERWALK SCALE 15 0 15 30 70 LENGTHS ARE IN METRES ORIGINAL SHEET SHEET 4 CRA SURVEY PTY LTD 1:1500 SIZE: A3 LAND SURVEYORS TOWN PLANNERS Digitally signed by: Digitally signed by: James Sprott (CRA Survey Pty Ltd), **DEVELOPMENT CONSULTANTS** Surveyor's Plan Version (9 (2.06.17)), Wyndham City Council, 02/06/2017 05/06/2017, 7A/346 Belmore Road office@crsurvey.com.au SPEAR Ref: S077691C Balwyn Vic 3103 Tel: 03 9890 0933





CRA SURVEY PTY LTD

SEE SHEET 4

MGA 94 ZONE 55

LAND SURVEYORS TOWN PLANNERS **DEVELOPMENT CONSULTANTS**

7A/346 Belmore Road office@crsurvey.com.au Balwyn Vic 3103 Tel: 03 9890 0933

REF: 3936PS12	VERSION: 9 (2.06.17)

SCALE 1:600 LENGTHS ARE IN METRES

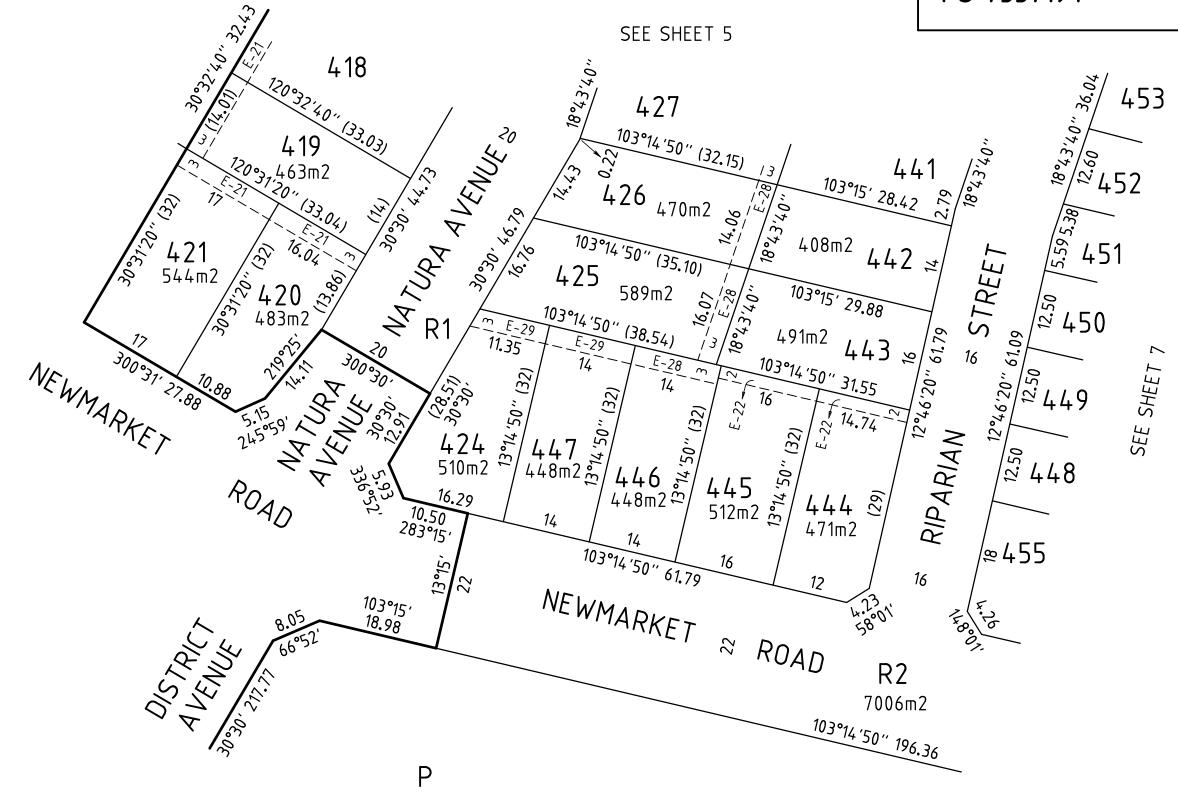
Surveyor's Plan Version (9 (2.06.17)), 02/06/2017

Digitally signed by: James Sprott (CRA Survey Pty Ltd),

Digitally signed by:

Wyndham City Council, 05/06/2017, SPEAR Ref: S077691C

SIZE: A3



SEE SHEET 4



CRA SURVEY PTY LTD

MGA 94 ZONE 55

LAND SURVEYORS TOWN PLANNERS DEVELOPMENT CONSULTANTS

7A/346 Belmore Road office@crsurvey.com.au Balwyn Vic 3103 Tel: 03 9890 0933

REF: 3936PS12	VERSION: 9 (2.06.17)

SCALE 6 0 6 12 18 2 1:600 LENGTHS ARE IN METRES

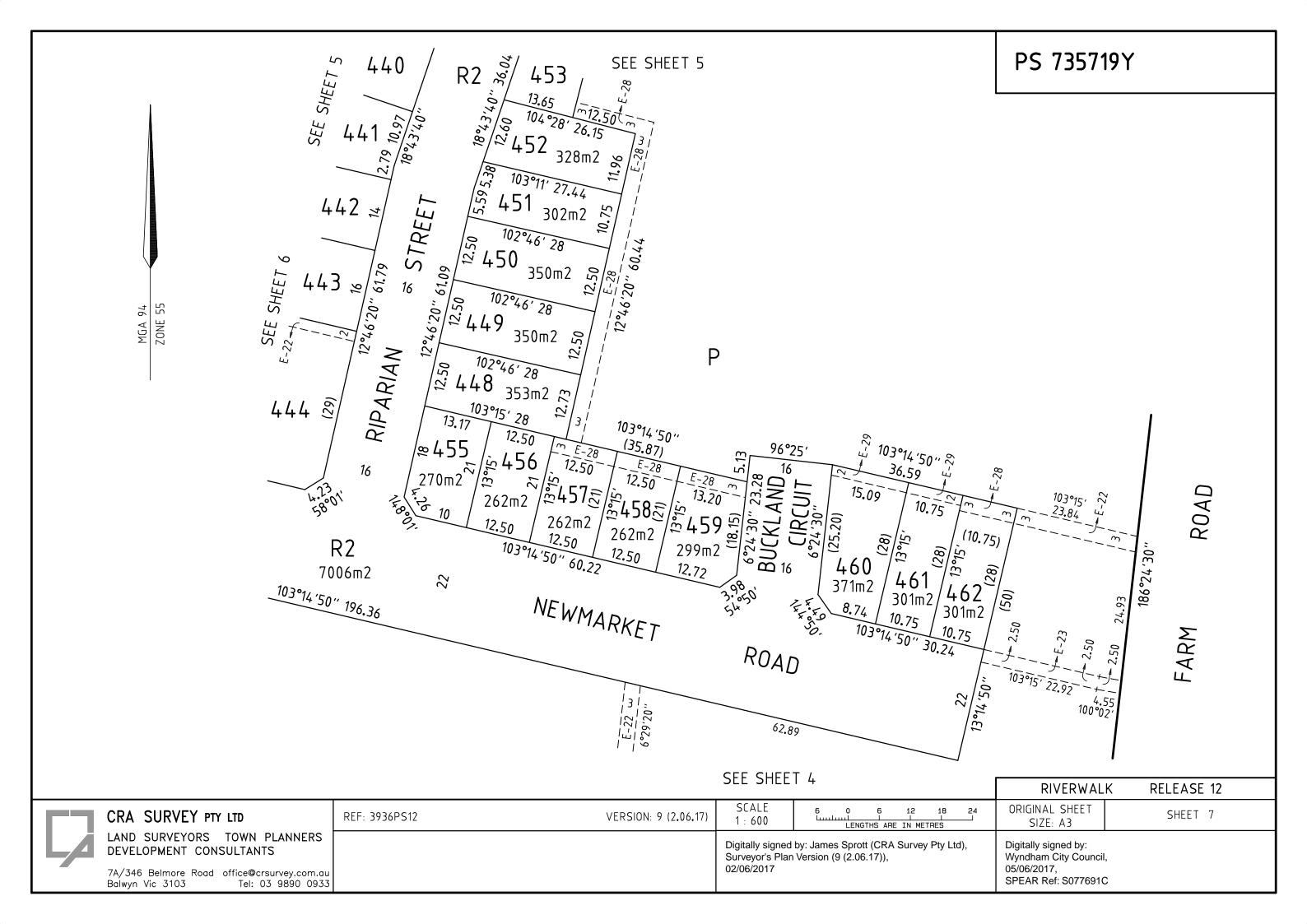
ORIGINAL SHEET
SIZE: A3

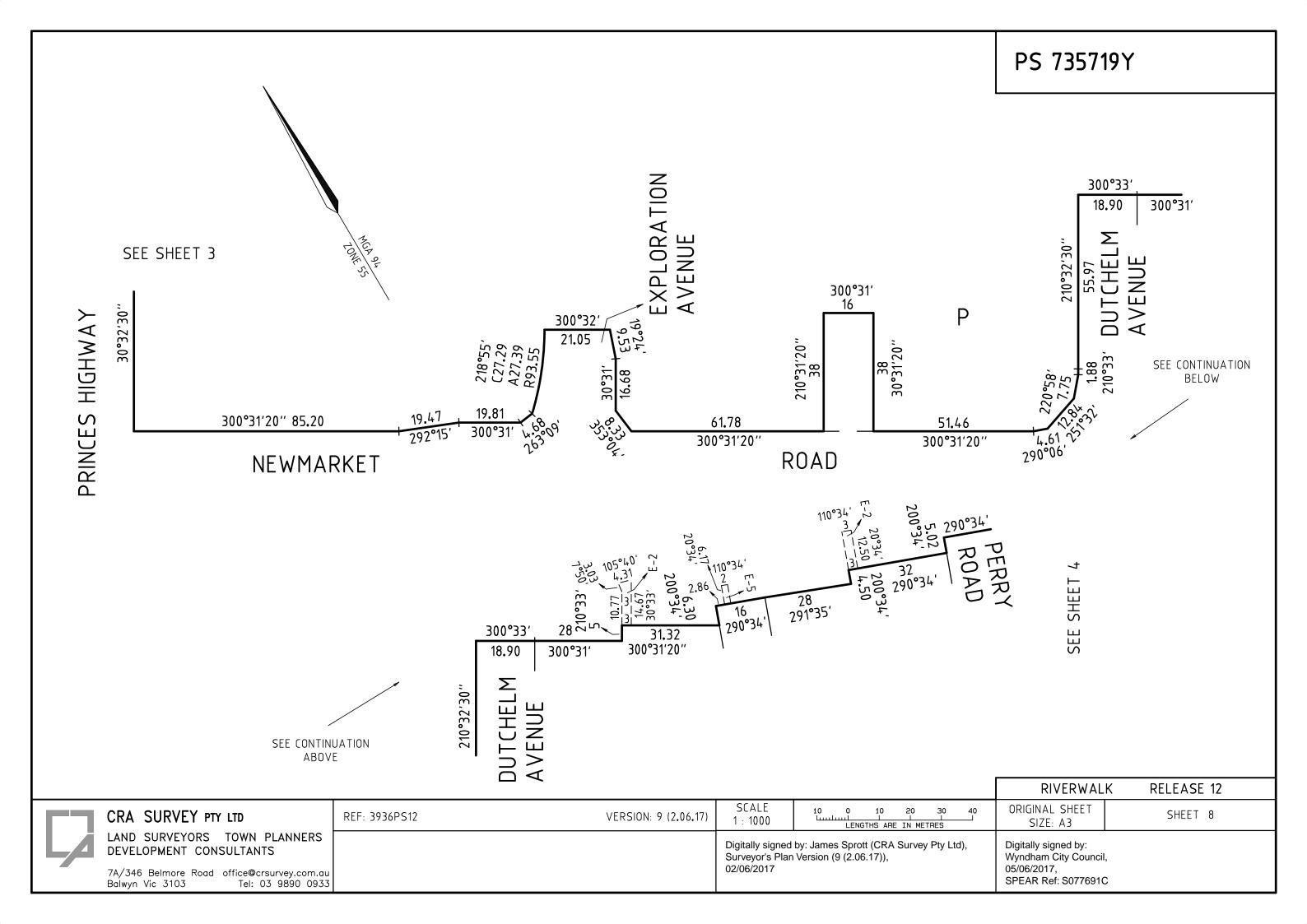
SHEET 6

RELEASE 12

Digitally signed by: James Sprott (CRA Survey Pty Ltd), Surveyor's Plan Version (9 (2.06.17)), 02/06/2017 Digitally signed by: Wyndham City Council, 05/06/2017, SPEAR Ref: S077691C

RIVERWALK





CREATION OF RESTRICTION "A"

LAND BURDENED AND LAND BENEFITED: REFER TO TABLE 1

DESCRIPTION OF RESTRICTION

The registered proprietor or proprietors for the time being of any burdened lot on this plan to which this restriction applies shall not build or permit to be built or remain on the lot any building other than a building which has been constructed in accordance with endorsed memorandum of common provisions registered in dealing no ______ which memorandum of common provisions is incorporated into this plan.

This restriction shall cease to have affect 10 years after the date of registration of this plan.

CREATION OF RESTRICTION "B"

LAND BURDENED AND LAND BENEFITED: REFER TO TABLE 1

DESCRIPTION OF RESTRICTION

The registered proprietor or proprietors for the time being of any burdened lot must not:

- build or erect or permit to be built or erected or remain on the burdened lot or any part of it, any building or structure other than a building or structure which has been constructed in accordance with plans, drawings, designs and specifications which have first been approved in writing by Places Victoria ABN 61 868 774 623 in accordance with Places Victoria's Riverwalk Design Requirements and Controls as amended from time to time;
- B2 erect or allow any signs to remain on the burdened lot other than the following:
 - B2.1 where a dwelling constructed on the burdened lot has been completed and is offered for sale (but not if the burdened lot remains vacant or the dwelling is partly completed and is offered for sale) any real estate agent's "for sale" sign not exceeding 2.4 metres x 1.8 metres; or
 - B2.2 during the period of construction of a dwelling on the burdened lot signs of builders and tradespersons who are carrying out construction work on the burdened lot;
- B3 use the burdened lot or any part of it as a display home except with Places Victoria's prior written consent.

Restriction B shall cease to have affect 10 years after the date of registration of this plan.

RIVERWALK RELEASE 12



REF: 3936PS12

02/06/2017

VERSION: 9 (2.06.17)

ORIGINAL SHEET SIZE: A3

SHEET 9

Digitally signed by: James Sprott (CRA Survey Pty Ltd), Surveyor's Plan Version (9 (2.06.17)),

TABLE 1
LAND BURDENED AND LAND BENEFITED – REFER RESTRICTIONS "A" AND "B"

CREATION OF RESTRICTION

BURDENED	BENEFITING LOTS
LOT No	
413	414
414	413, 415
415	414, 416
416	415, 417
417	416, 418
418	417, 419
419	418, 420, 421
420	419, 421
421	419, 420
424	425, 447
425	424, 426, 443, 446, 447
426	425, 427, 442
427	426, 428, 441
428	427, 429, 440, 441
429	428, 430, 439, 440
430	429, 431, 438, 439
431	430, 432, 437, 438
432	431, 437
437	431, 432, 438
438	430, 431, 437, 439
439	429, 430, 438, 440
440	428, 429, 439, 441

BURDENED	BENEFITING LOTS
LOT No	
441	427, 428, 440, 442
442	426, 441, 443
443	425, 442, 444, 445, 446
444	443, 445
445	443, 444, 446
446	425, 443, 445, 447
447	424, 425, 446
448	449, 455, 456, 457
449	448, 450
450	449, 451
451	450, 452
452	451, 453
453	452
455	448, 456
456	448, 455, 457
457	448, 456, 458
458	457, 459
459	458
460	461
461	460, 462
462	461

RIVERWALK RELEASE 12



CRA SURVEY PTY LTD

LAND SURVEYORS TOWN PLANNERS DEVELOPMENT CONSULTANTS

7A/346 Belmore Road office@crsurvey.com.au Balwyn Vic 3103 Tel: 03 9890 0933 REF: 3936PS12

VERSION: 9 (2.06.17)

ORIGINAL SHEET SIZE: A3

SHEET 10

Digitally signed by: James Sprott (CRA Survey Pty Ltd), Surveyor's Plan Version (9 (2.06.17)), 02/06/2017